## B5412 SKIPPOOL ROAD




SUMMER VIEWPOINT 1: VIEW FROM BRECK ROAD / WYRE WAY AT THE A585, LOOKING SOUTH EAST.

## B5412 SKIPPOOL ROAD



Crown copyright and database rights 2016 OS 100030649

WINTER VIEWPOINT 1: VIEW FROM BRECK ROAD / WYRE WAY AT THE A585, LOOKING SOUTH EAST.





**highways** england



Project	A585 WINDY HARBOUR
TO S	SKIPPOOL IMPROVEMENT SCHEME
Drawing title	

LANDSCAPE: SUMMER & WINTER REPRESENTATIVE

PRELIMINARY ENVIRONMENTAL INFORMATION REPORT					
Scale	1:25 000	Date - 21.03.1	8		
Drawn By	J.NORMAN				
Checked By	K.BURROWS				
Approved By	D.HOURD				
Project No.	UA009921	Original Size	А3		
Drawing number	FIGURE 8.3		Rev 01		

## SCHEME EXTENT



SUMMER VIEWPOINT 2: VIEW FROM RESIDENTIAL PROPERTIES ON BRECK ROAD, LOOKING NORTH WEST.



Crown copyright and database rights 2016 OS 100030649

WINTER VIEWPOINT 2: VIEW FROM RESIDENTIAL PROPERTIES ON BRECK ROAD, LOOKING NORTH WEST.

01	S2	21.03.18	PEIR	JN	KB	DH
Rev	Status	Rev. Date	Purpose of revision	Drawn	Checkd	Apprv'd





Registered office: Coordinating office: Marring focus: Sin Floor 40 Flaradoy Street Condon Style Floor Condon Tel: 44 (0)1925 800700

Project	A585 WINDY HARBOUR
ТО	SKIPPOOL IMPROVEMENT SCHEME
Drawing titl	le.

LANDSCAPE: SUMMER & WINTER REPRESENTATIVE

	PRELIMINAF	RY ENVIRONMENTAL INFO	RMATION REF	PORT
E	Scale	1:25 000	Date - 21.03.1	8
	Drawn By	J.NORMAN	•	
	Checked By	K.BURROWS		
	Approved By	D.HOURD		
	Project No.	UA009921	Original Size	А3
	Drawing number	FIGURE 8.3		Rev O1

K:\projects\UA008015 - A585 - M56\A585\PEIR JANUARY 2018\8.3-UA008015-UE31D-01-PEIR-Summer-Winter-Viewpoints



SUMMER VIEWPOINT 3: VIEW FROM RESIDENTIAL PROPERTIES ON OLD MAINS LANE, LOOKING SOUTH.



WINTER VIEWPOINT 3: VIEW FROM RESIDENTIAL PROPERTIES ON OLD MAINS LANE, LOOKING SOUTH.

01	S2	21.03.18	PEIR	JN	KB	DH
Rev	Status	Rev. Date	Purpose of revision	Drawn	Checkd	Apprv'd







Project	A585 WINDY HARBOUR
TO	SKIPPOOL IMPROVEMENT SCHEME
Drawing tit	e

LANDSCAPE: SUMMER & WINTER REPRESENTATIVE VIEWPOINT 3

PRELIMINARY ENVIRONMENTAL INFORMATION REPORT			
Scale	1:25 000	Date - 21.03	.18
Drawn By	J.NORMAN		
Checked By	K.BURROWS		
Approved By	D.HOURD		
Project No.	UA009921	Original Size	А3
Drawing numbe	FIGURE 8.3		Rev O1

Crown copyright and database rights 2016 OS 100030649 www.arcads.com FI

Ktyrojects\UA008015-A585-M56iA585)PEIR JANUARY 2018 8.3-UA008015-UE31D-01-PEIR-Summer-Winter-View



SUMMER VIEWPOINT 4: VIEW FROM THE A585 MAINS LANE, LOOKING WEST.



WINTER VIEWPOINT 4: VIEW FROM THE A585 MAINS LANE, LOOKING WEST.

	ı	ſ	I	ı	ı		í
							1
							1
01	S2	21.03.18	PEIR	JN	KB	DH	Ė
Rev	Status	Rev. Date	Purpose of revision	Drawn	Checkd	Apprv'd	l L







LANDSCAPE: SUMMER & WINTER REPRESENTATIVE


Project	A585 WINDY HARBOUR	PRELIMINA	RY ENVIRONMENTAL INFO	RMATION RE	PORT
TO:	SKIPPOOL IMPROVEMENT SCHEME	Scale	1:25 000	Date - 21.03.1	8
Drawing title	e	Drawn By	J.NORMAN	•	
		Checked By	K.BURROWS		
	LANDSCAPE:	Approved By	D.HOURD		
	SUMMER & WINTER	Project No.	UA009921	Original Size	А3

FIGURE 8.3

Crown copyright and database rights 2016 OS 100030649



SUMMER VIEWPOINT 5: VIEW FROM PROW 5-11-FP-8, LOOKING NORTH EAST.



WINTER VIEWPOINT 5: VIEW FROM PROW 5-11-FP-8, LOOKING NORTH EAST.

01	S2	21.03.18	PEIR	JN	KB	DH
Rev	Status	Rev. Date	Purpose of revision	Drawn	Checkd	Apprv'd







TO SKIPPOOL IMPROVEMENT SCHEME

LANDSCAPE: SUMMER & WINTER REPRESENTATIVE VIEWPOINT 5

	PRELIMINA	ARY ENVIRONMENTAL INFO	RMATION REF	PORT
<b>፤</b>	Scale	1:25 000	Date - 21.03.1	8
	Drawn By	J.NORMAN		
	Checked By	K.BURROWS		
	Approved By	D.HOURD		
	Project No.	UA009921	Original Size	A3
	Drawing number	EICLIDE 0.2		Rev

Crown copyright and database rights 2016 OS 100030649 www.aicads.com KiprojectsIVA008015 - A585 - M56VA585/PEIR JANUARY 2018/8.3-UA008015-UE31D-01-PEIR-Summer-Winter-Viewpoi



SUMMER VIEWPOINT 6: VIEW FROM RESIDENTIAL PROPERTIES ON LITTLE POULTON LANE, LOOKING EAST.



WINTER VIEWPOINT: VIEW FROM RESIDENTIAL PROPERTIES ON LITTLE POULTON LANE, LOOKING EAST.

	ı	I	I	1	ı	
01	S2	21.03.18	PEIR	JN	KB	DH
Rev	Status	Rev. Date	Purpose of revision	Drawn	Checkd	Apprv'd







LANDSCAPE: SUMMER & WINTER REPRESENTATIVE VIEWPOINTS 6

Project A585 WINDY HARBOUR	PRELIMINARY ENVIRONMENTAL INFORMATION R				
TO SKIPPOOL IMPROVEMENT SCHEME	Scale	1:25 000	Date - 21.03.1	8	
Drawing title	Drawn By	J.NORMAN			
	Checked By	K.BURROWS			
LANDSCAPE:	Approved By	D.HOURD			
SUMMER & WINTER	Project No.	UA009921	Original Size	А3	

FIGURE 8.3



SUMMER VIEWPOINT 7: VIEW FROM THE A586 GARSTANG ROAD EAST, ADJACENT TO RESIDENTIAL PROPERTIES, LOOKING EAST.



WINTER VIEWPOINT 7: VIEW FROM THE A586 GARSTANG ROAD EAST, ADJACENT TO RESIDENTIAL PROPERTIES, LOOKING EAST.

01	S2	21.03.18	PEIR	JN	KB	DH
Rev	Status	Rev. Date	Purpose of revision	Drawn	Checkd	Apprv'd







TO SKIPPOOL IMPROVEMENT SCHEME
Drawing title
LANDSCAPE:

A585 WINDY HARBOUR

LANDSCAPE: SUMMER & WINTER REPRESENTATIVE VIEWPOINTS 7

PRELIMINA	ARY ENVIRONMENTAL INFO	RMATION REF	PORT
Scale	1:25 000	Date - 21.03.1	8
Drawn By	J.NORMAN		
Checked By	K.BURROWS		
Approved By	D.HOURD		
Project No.	UA009921	Original Size	АЗ
Drawing number	FIGURE 8.3		Rev 01

K:\projects\UA008015 - A585 - M56\A585\PEIR JANUARY 2016\8.3-UA008015-UE31D-01-PEIR-Summer-Winter-Viewpoints.dwg



SUMMER VIEWPOINT 8: VIEW FROM PROW 5-11-FP-6, LOOKING NORTH EAST



WINTER VIEWPOINT 8: VIEW FROM PROW 5-11-FP-6, LOOKING NORTH EAST.









Project	A585 WINDY HARBOUR
TO S	KIPPOOL IMPROVEMENT SCHEME
Drawing title	
	I ANDSCADE:

LANDSCAPE: SUMMER & WINTER REPRESENTATIVE VIEWPOINT 8

	PRELIMINARY ENVIRONMENTAL INFORMATION REPORT				
E	Scale	1:25 000	Date - 21.03.1	8	
	Drawn By	J.NORMAN			
	Checked By	K.BURROWS			
	Approved By	D.HOURD			
	Project No.	UA009921	Original Size	АЗ	
	Drawing number	FIGURE 8.3		Rev O1	



SUMMER VIEWPOINT 9: VIEW FROM PROW 5-11-FP-2, WHERE IT CROSSES THE A585 GARSTANG NEW ROAD, LOOKING SOUTH EAST.



WINTER VIEWPOINT 9: VIEW FROM PROW 5-11-FP-2, WHERE IT CROSSES THE A585 GARSTANG NEW ROAD, LOOKING SOUTH EAST.





**highways** england



LANDSCAPE: SUMMER & WINTER REPRESENTATIVE VIEWPOINT 9

A585 WINDY HARBOUR

TO SKIPPOOL IMPROVEMENT SCHEME

PRELIMINARY ENVIRONMENTAL INFORMATION REPORT							
Scale	1:25 000	Date - 21.03.1	8				
Drawn By	J.NORMAN						
Checked By	K.BURROWS						
Approved By	D.HOURD						
Project No.	UA009921	Original Size	А3				
Drawing number	FIGURE 8.3		Rev 01				

Crown copyright and database rights 2016 OS 100030649



SUMMER VIEWPOINT 10a: VIEW FROM THE B5260 LODGE LANE, LOOKING NORTH EAST (A)



WINTER VIEWPOINT 10a: VIEW FROM THE B5260 LODGE LANE, LOOKING NORTH EAST (A)

							1
							1
01	S2	21.03.18	PEIR	JN	KB	DH	
Rev	Status	Rev. Date	Purpose of revision	Drawn	Checkd	Apprv'd	







LANDSCAPE: SUMMER & WINTER REPRESENTATIVE

Project	A585 WINDY HARBOUR	PRELIMINARY ENVIRONMENTAL INFORMATION REF				
TO SKIPPOOL IMPROVEMENT SCHEME		Scale	1:25 000	Date - 21.03.	18	
Drawing title		Drawn By	J.NORMAN			
		Checked By	K.BURROWS			
LANDSCAPE: SUMMER & WINTER		Approved By	D.HOURD			
		Project No.	UA009921	Original Size	А3	

FIGURE 8.3



SUMMER VIEWPOINT 10b: VIEW FROM THE B5260 LODGE LANE, LOOKING NORTH WEST



Crown copyright and database rights 2016 OS 100030649

WINTER VIEWPOINT 10b: VIEW FROM THE B5260 LODGE LANE, LOOKING NORTH WEST

JN KB DH S2 21.03.18 PEIR







LANDSCAPE: SUMMER & WINTER VIEWPOINT 10b

Project A585 WINDY HARBOUR	PRELIMINARY ENVIRONMENTAL INFORMATION REPORT			
TO SKIPPOOL IMPROVEMENT SCHEME	Scale	1:25 000	Date - 21.03.18	
Drawing title	Drawn By	J.NORMAN		
	Checked By	K.BURROWS		
LANDSCAPE:	Approved By	D.HOURD		

АЗ

REPRESENTATIVE


FIGURE 8.3

UA009921



VIEWPOINT 11: VIEW FROM THE A585 MAINS LANE, ADJACENT TO RESIDENTIAL PROPERTIES, LOOKING SOUTH.

## SCHEME EXTENT



VIEWPOINT 11: VIEW FROM THE A585 MAINS LANE, ADJACENT TO RESIDENTIAL PROPERTIES, LOOKING SOUTH.

01	S2	21.03.18	PEIR	JN	KB	DH
Rev	Status	Rev. Date	Purpose of revision	Drawn	Checkd	Apprv'd







LANDSCAPE: SUMMER & WINTER REPRESENTATIVE

Project	A585 WINDY HARBOUR	PRELIMINARY ENVIRONMENTAL INFORMATION REPORT				
TO SKIPPOOL IMPROVEMENT SCHEME		Scale	1:25 000	Date - 21.03.1	18	
Drawing tit	le	Drawn By	J.NORMAN	21.00.1		
		Checked By	K.BURROWS			
	LANDSCAPE:	Approved By	D.HOURD			
	SUMMER & WINTER	Project No.	UA009921	Original Size	A3	

FIGURE 8.3

Rev 01

Crown copyright and database rights 2016 OS 100030649



SUMMER VIEWPOINT 12: VIEW FROM THE WYRE WAY AT THE CROSSING WITH THE A588 SHARD ROAD, LOOKING SOUTH.



Crown copyright and database rights 2016 OS 100030649

WINTER VIEWPOINT 12: VIEW FROM THE WYRE WAY AT THE CROSSING WITH THE A588 SHARD ROAD, LOOKING SOUTH.

l .						
01	S2	21.03.18	PEIR	JN	KB	DH
Rev	Status	Rev. Date	Purpose of revision	Drawn	Checkd	Apprv'd







TO SKIPPOOL IMPROVEMENT SCHEME LANDSCAPE:

A585 WINDY HARBOUR

LANDSCAPE: SUMMER & WINTER REPRESENTATIVE VIEWPOINT 12

PRELIMINARY ENVIRONMENTAL INFORMATION REPORT					
Scale	1:25 000	Date - 21.03.1	8		
Drawn By	J.NORMAN				
Checked By	K.BURROWS				
Approved By	D.HOURD				
Project No.	UA009921	Original Size	А3		
Drawing number FIGURE 8.3					

K:\projects\UA008015 - A585 - M56\A585\PEIR JANUARY 2016\8.3-UA008015-UE31D-01-PEIR-Summer-Winter-Viewpoints.dwg



SUMMER VIEWPOINT 13: VIEW FROM THE A588 SHARD ROAD ADJACENT TO SHARD BRIDGE FARM, LOOKING SOUTH.



WINTER VIEWPOINT 13: VIEW FROM THE A588 SHARD ROAD ADJACENT TO SHARD BRIDGE FARM, LOOKING SOUTH.









LANDSCAPE: SUMMER & WINTER REPRESENTATIVE VIEWPOINT 13

A585 WINDY HARBOUR

TO SKIPPOOL IMPROVEMENT SCHEME

PRELIMINARY ENVIRONMENTAL INFORMATION REPORT					
Scale	1:25 000	Date - 21.03.1	8		
Drawn By	J.NORMAN				
Checked By	K.BURROWS				
Approved By	D.HOURD				
Project No.	UA009921	Original Size	А3		
Drawing number	FIGURE 8.3		Rev 01		

K:\projects\UA008015 - A585 - M56\A585\PEIR JANUARY 2018\8.3-UA008015-UE31D-01-PEIR-Summer-Winter-Viewpoints.dw



SUMMER VIEWPOINT 14: (A-VP1) VIEW FROM THE A586 GARSTANG ROAD ADJACENT TO RESIDENTIAL PROPERTIES, LOOKING WEST.



WINTER VIEWPOINT 14: (A-VP1) VIEW FROM THE A586 GARSTANG ROAD ADJACENT TO RESIDENTIAL PROPERTIES, LOOKING WEST.

01	S2	21.03.18	PEIR	JN	KB	DH	
Rev	Status	Rev. Date	Purpose of revision	Drawn	Checkd	Appry'd	





ARCADIS

Inglesered direct

Coordinating villace

Marring Nouse

22 Carlaties Place

Brithwood Plant

SWIP 1JA

Tel: 44 (0)11558 500700

Project	A585 WINDY HARBOUR
то	SKIPPOOL IMPROVEMENT SCHEME
Drawing title	_

LANDSCAPE: SUMMER & WINTER REPRESENTATIVE

	PRELIMINA	ARY ENVIRONMENTAL INFO	RMATION REF	PORT
:	Scale	1:25 000	Date - 21.03.1	8
	Drawn By	J.NORMAN		
	Checked By	K.BURROWS		
	Approved By	D.HOURD		
	Project No.	UA009921	Original Size	А3
	Drawing number	FIGURE 8.3		Rev 01

Crown copyright and database rights 2016 OS 100030649 www.arcads.com Kt/projects/UA008015 - A585 - M56/A585/PEIR JANUARY 2018/6.3-UA008015-UE31D-01-PEIR-Summer-Winter-Viewpo



SUMMER VIEWPOINT 15: (A-VP2) VIEW FROM SINGLETON FARM ON CARR LANE, LOOKING NORTH.



WINTER VIEWPOINT 15: (A-VP2) VIEW FROM SINGLETON FARM ON CARR LANE, LOOKING NORTH.

01	S2	21.03.18	PEIR	JN	KB	DH
Rev	Status	Rev. Date	Purpose of revision	Drawn	Checkd	Apprv'd







Project	A585 WINDY HARBOUR
TO	SKIPPOOL IMPROVEMENT SCHEME
Drawing titl	е
	LANDSCAPE:
	SUMMER& WINTER

LANDSCAPE: SUMMER& WINTER REPRESENTATIVE VIEWPOINT 15

PRELIMINARY ENVIRONMENTAL INFORMATION REPORT						
Scale	1:25 000	Date - 21.03.1	8			
Drawn By	J.NORMAN					
Checked By	K.BURROWS					
Approved By	D.HOURD					
Project No.	UA009921	Original Size	АЗ			
Drawing number	FIGURE 8.3		Rev 01			

Crown copyright and database rights 2016 OS 100030649 www.uicads.com

K\projectsIUA008015 - A585 - M560A585/PEIR JANUARY 20188.3-UA008015-UE31D-01-PEIR-Summer-Winter-Vin



SUMMER VIEWPOINT 16: (A-VP3) VIEW FROM GRANGE ROAD, LOOKING NORTH WEST.



WINTER VIEWPOINT 16: (A-VP3) VIEW FROM GRANGE ROAD, LOOKING NORTH WEST.









LANDSCAPE: SUMMER & WINTER REPRESENTATIVE VIEWPOINT 16

A585 WINDY HARBOUR

TO SKIPPOOL IMPROVEMENT SCHEME

PRELIMINA	RY ENVIRONMENTAL INFO	RMATION REF	PORT
Scale	1:25 000	Date - 21.03.1	8
Drawn By	J.NORMAN		
Checked By	K.BURROWS		
Approved By	D.HOURD		
Project No.	UA009921	Original Size	A3

VIEWPOINT 16 Prawing number FIGURE 8.3


ojects\UA008015 - A585 - M56\A585\PEIR JANUARY 2018\8.3-UA008015-UE31D-01-PEIR-Summer-Winter-Viewpoints.dv



SUMMER VIEWPOINT 17: (A-VP4) VIEW FROM WYRE WAY AT THE JUNCTION WITH WYRE ROAD ADJACENT TO RESIDENTIAL PROPERTIES, LOOKING SOUTH.



WINTER VIEWPOINT 17: (A-VP4) VIEW FROM WYRE WAY AT THE JUNCTION WITH WYRE ROAD ADJACENT TO RESIDENTIAL PROPERTIES, LOOKING SOUTH.









riojeci	A585 WINDY HARBOUR
то	SKIPPOOL IMPROVEMENT SCHEME
Drawing title	,


LANDSCAPE: SUMMER & WINTER REPRESENTATIVE

PRELIMINARY ENVIRONMENTAL INFORMATION REPORT						
Scale	1:25 000	Date - 21.03.1	8			
Drawn By	J.NORMAN					
Checked By	K.BURROWS					
Approved By	D.HOURD					
Project No.	UA009921	Original Size	А3			
Drawing number	FIGURE 8.3		Rev 01			

Crown copyright and database rights 2016 OS 100030649



VIEWPOINT 1: VIEW FROM BRECK ROAD / WYRE WAY AT THE A585, LOOKING SOUTH EAST.



VIEWPOINT 2: VIEW FROM RESIDENTIAL PROPERTIES ON BRECK ROAD, LOOKING NORTH WEST.







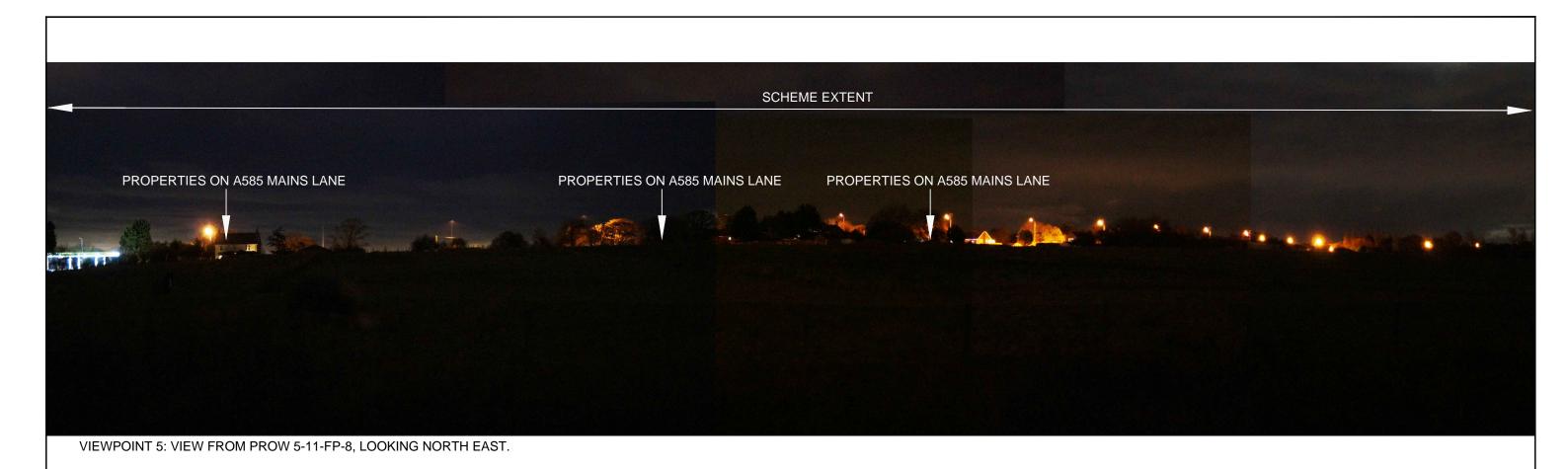


10,000	A585 WINDY HARBOUR
TO S	SKIPPOOL IMPROVEMENT SCHEME
Drawing title	

LANDSCAPE: NIGHT-TIME VIEWPOINTS 1 & 2

	PRELIMINARY ENVIRONMENTAL INFORMATION REPORT				
	Scale 1:25 000 Date - 21.03.18				
	Drawn By	J.NORMAN			
	Checked By	K.BURROWS			
	Approved By				
	Project No. UA009921		Original Size	A:	
Drawing number FIGURE 8.4				Re <sup>r</sup>	

Crown copyright and database rights 2016 OS 100030649 www.arcadds.com Kyprojects\UA008015 - ASS5 - M56/ASSS/PEIR JANUARY 2018/8.4-UA008015-UE31D-01-PEIR-Nightime-View





VIEWPOINT 6: VIEW FROM RESIDENTIAL PROPERTIES ON LITTLE POULTON LANE, LOOKING EAST.











A585 WINDY HARBOUR	ı
TO SKIPPOOL IMPROVEMENT SCHEME	ŀ
ving title	I

LANDSCAPE: NIGHT-TIME VIEWPOINTS 5 & 6

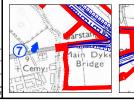
PRELIMINARY ENVIRONMENTAL INFORMATION REPORT					
Scale	1:25 000	Date - 21.03.1	8		
Drawn By	J.NORMAN				
Checked By	K.BURROWS				
Approved By	D.HOURD				
Project No.	UA009921	Original Size	А3		
Drawing number	FIGURE 8.4		Rev 01		





VIEWPOINT 9: VIEW FROM PROW 5-11-FP-2, WHERE IT CROSSES THE A585 GARSTANG NEW ROAD, LOOKING SOUTH EAST.











	1
	1
	1
	1
	1
	1
	1

Project A585 WINDY HARBOUR				
TO S	KIPPOOL IMPROVEMENT SCHEME	Scale		
Drawing title		Drawn B		
		Checked		
	I VNDCVDE:	Approve		

LANDSCAPE: NIGHT-TIME VIEWPOINTS 7 & 9

PRELIMINARY ENVIRONMENTAL INFORMATION REF				
Scale	cale 1:25 000 Date - 21.03.18			
Drawn By	J.NORMAN			
Checked By K.BURROWS				
Approved By	Approved By D.HOURD			
Project No. UA009921		Original Size	А3	
Drawing number FIGURE 8.4			Rev 01	



VIEWPOINT 10: VIEW FROM THE B5260 LODGE LANE, LOOKING NORTH EAST (A), AND NORTH WEST (B).



VIEWPOINT 13: VIEW FROM THE A588 SHARD ROAD ADJACENT TO SHARD BRIDGE FARM, LOOKING SOUTH.











iojeci	A585 WINDY HARBOUR			
TO SK	IPPOOL IMPROVEMENT SCHEME			
rawing title				

LANDSCAPE: NIGHT-TIME VIEWPOINTS 10 & 13


PRELIMINARY ENVIRONMENTAL INFORMATION REPORT					
Scale	1:25 000	Date - 21.03.1	8		
Drawn By	J.NORMAN				
Checked By	K.BURROWS				
Approved By	D.HOURD				
Project No.	UA009921	Original Size	АЗ		
Drawing number	FIGURE 8.4		Rev 01		

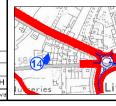


VIEWPOINT 14: (A-VP1): VIEW FROM THE A586 GARSTANG ROAD ADJACENT TO RESIDENTIAL PROPERTIES, LOOKING WEST.



VIEWPOINT 16: (A-VP3) VIEW FROM GRANGE ROAD, LOOKING NORTH WEST.











LANDSCAPE: NIGHT-TIME VIEWPOINTS 14 & 16

Project A585 WINDY HARBOUR	PRELIMIN	ARY ENVIRONMENTA	L INFORMATION RE	POR1
TO SKIPPOOL IMPROVEMENT SCHEME	Scale	1:25 000	Date - 21.03.	18
Drawing title	Drawn By	J.NORMAN	•	
	Checked By	K.BURROWS		
LANDSCAPE:	Approved By	D.HOURD		
NIGHT-TIME	Project No.	UA009921	Original Size	A3


FIGURE 8.4



VIEWPOINT 2: VIEW FROM RESIDENTIAL PROPERTIES ON BRECK ROAD, LOOKING NORTH WEST.



VIEWPOINT 2 PHOTOMONTAGE YEAR 15: VIEW FROM RESIDENTIAL PROPERTIES ON BRECK ROAD, LOOKING NORTH WEST.



highways england



Project A585 WINDY HARBOUR	PRELIMINARY ENVIRONMENTAL INFORMATION RE			
TO SKIPPOOL IMPROVEMENT SCHEME	Scale	1:25 000	Date - 21.03.1	8
Drawing title	Drawn By	J.NORMAN		
	Checked By	K.BURROWS		
LANDSCAPE:	Approved By	D.HOURD		
PHOTOMONTAGE AT VIEWPOINT LOCATION 2 VIEW FROM RESIDENTIAL PROPERTIES, ON	Project No.	UA009921	Original Size	A3
BRECK ROAD, LOOKING NORTH WEST	Drawing number	FIGURE 8.5		Rev 01

Crown copyright and database rights 2016 OS 100030649



VIEWPOINT 7: VIEW FROM THE A586 GARSTANG ROAD EAST, ADJACENT TO RESIDENTIAL PROPERTIES, LOOKING EAST.



VIEWPOINT 7 PHOTOMONTAGE YEAR 15: VIEW FROM THE A586 GARSTANG ROAD EAST, ADJACENT TO RESIDENTIAL PROPERTIES, LOOKING EAST.

								8/
								-
							l	
01	S2	21.03.18	PEIR	JN	KB	DH		77.
Rev	Status	Rev. Date	Purpose of revision	Drawn	Checkd	Apprv'd		Š



highways england
A DCA DIC I



Drawing this					
Drawing title					
TO SKIPPOOL IMPROVEMENT SCHEME					
Project A585 WINDY HARBOUR					

LANDSCAPE:
PHOTOMONTAGE AT VIEWPOINT LOCATION 7
VIEW FROM THE A586 GARSTANG ROAD
EAST, ADJACENT TO RESIDENTIAL
PROPERTIES, LOOKING EAST

	PRELIMINARY ENVIRONMENTAL INFORMATION REPORT				
:	Scale	1:25 000	Date - 21.03.1	8	
	Drawn By	J.NORMAN			
	Checked By	K.BURROWS			
_	Approved By	D.HOURD			
7	Project No.	UA009921	Original Size	А3	
	Drawing number	FIGURE 8.5		Rev 01	

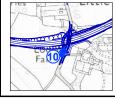


VIEWPOINT 10a: VIEW FROM THE B5260 LODGE LANE, LOOKING NORTH EAST



VIEWPOINT 10a PHOTOMONTAGE YEAR 15: VIEW FROM THE B5260 LODGE LANE, LOOKING NORTH EAST









LANDSCAPE:
PHOTOMONTAGE AT VIEWPOINT
LOCATION 10a
VIEW FROM THE B5260 LODGE LANE,
LOOKING NORTH EAST

Project A585 WINDY HARBOUR	PRELIMINARY ENVIRONMENTAL INFORMATION REPORT			
TO SKIPPOOL IMPROVEMENT SCHEME	Scale	1:25 000	Date - 21.03.1	8
Drawing title	Drawn By	J.NORMAN		
LANDSCAPE:	Checked By	K.BURROWS		
PHOTOMONTAGE AT VIEWPOINT	Approved By	D.HOURD		
LOCATION 10a	Project No.	UA009921	Original Size	А3

FIGURE 8.5