

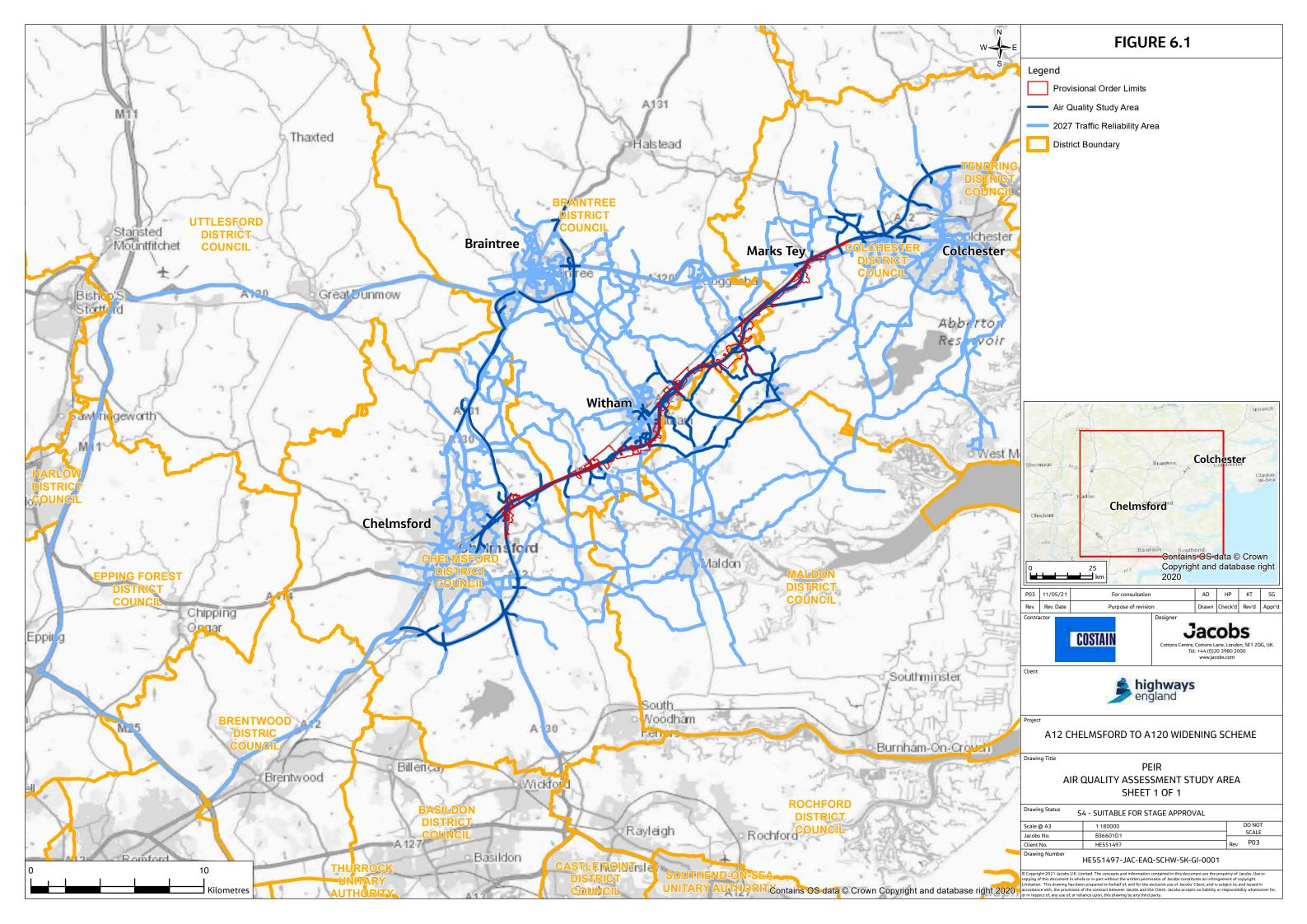
A12 Chelmsford to A120 widening scheme

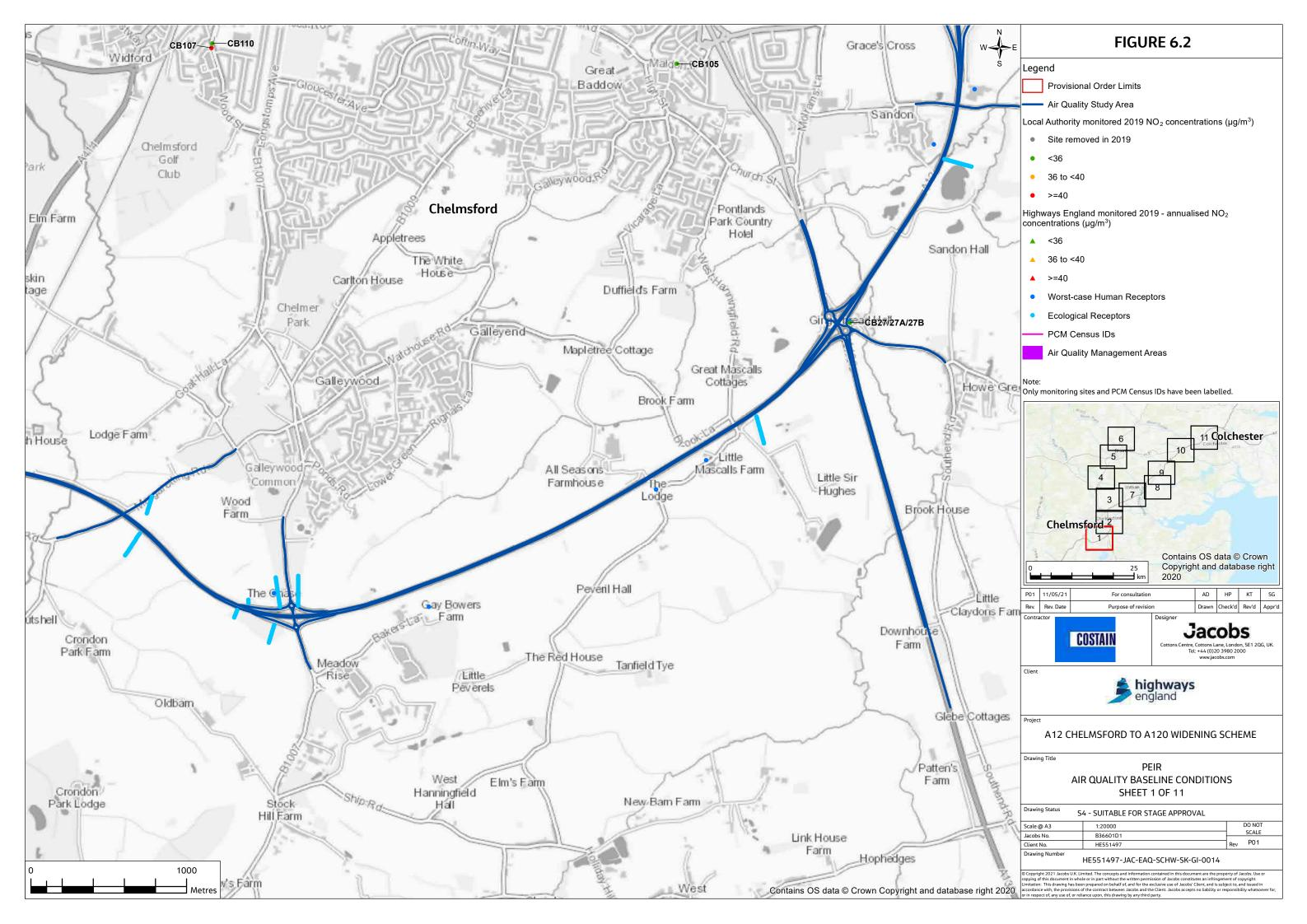


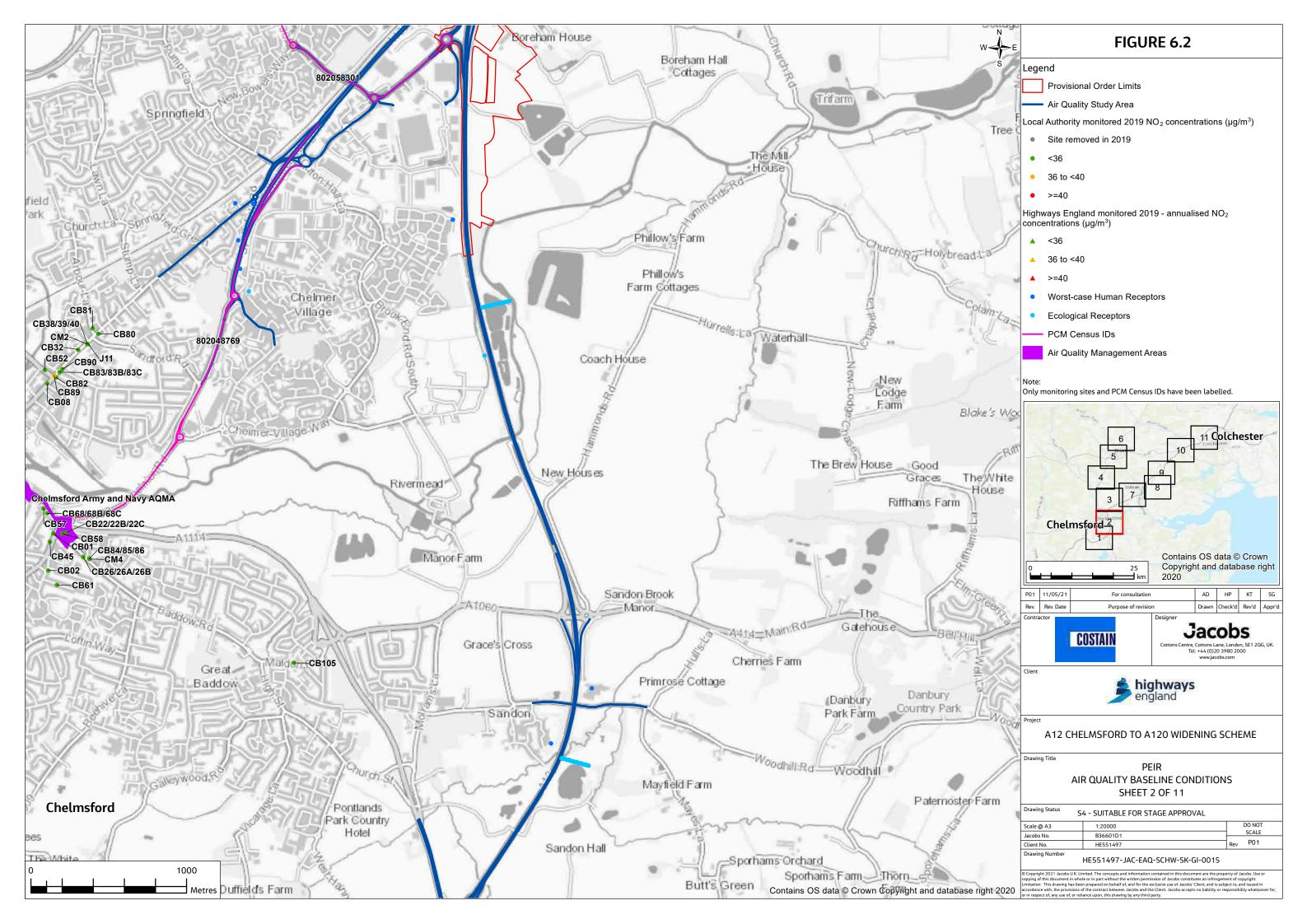
PRELIMINARY ENVIRONMENTAL INFORMATION REPORT

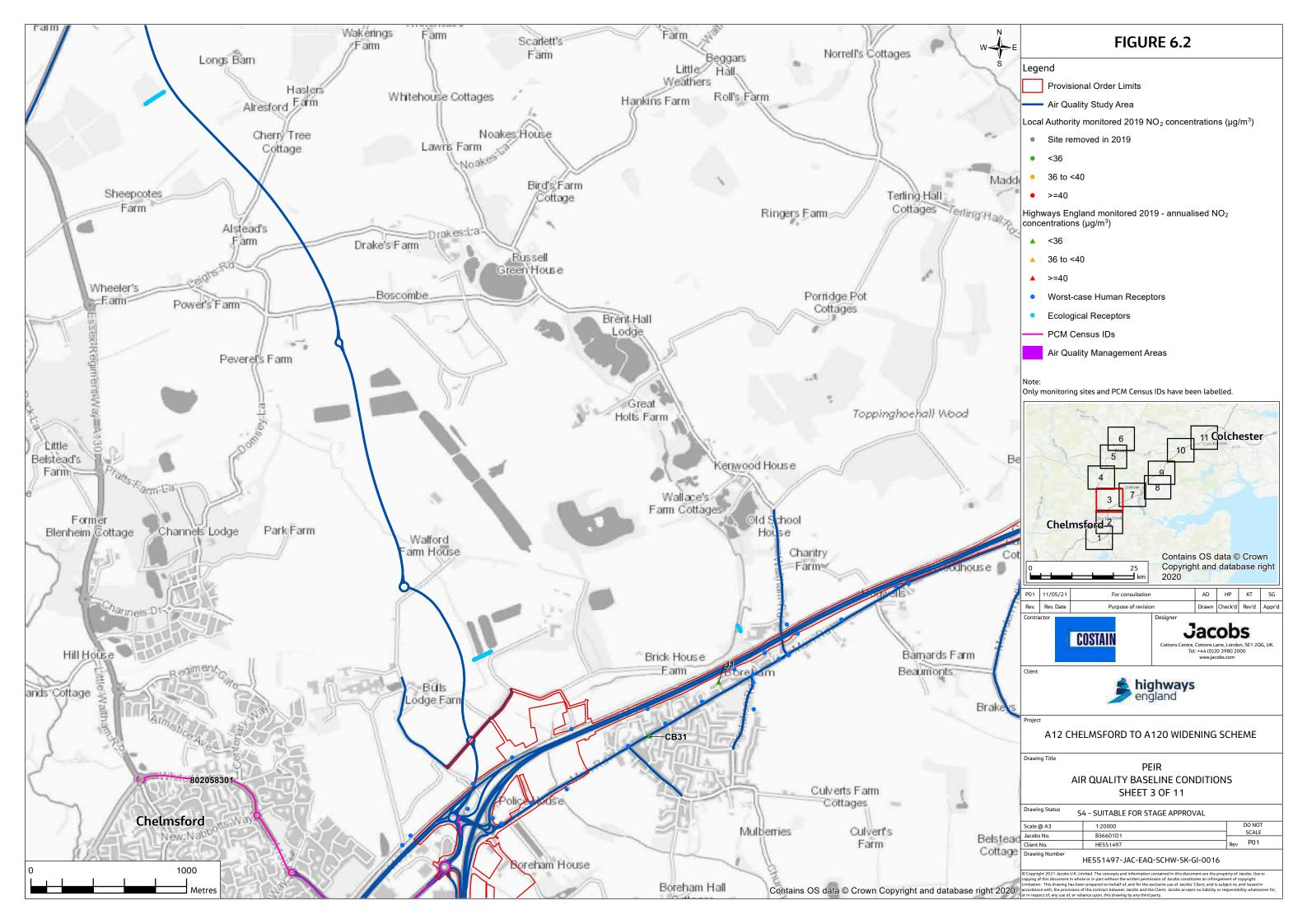
CHAPTER 6 – AIR QUALITY FIGURES

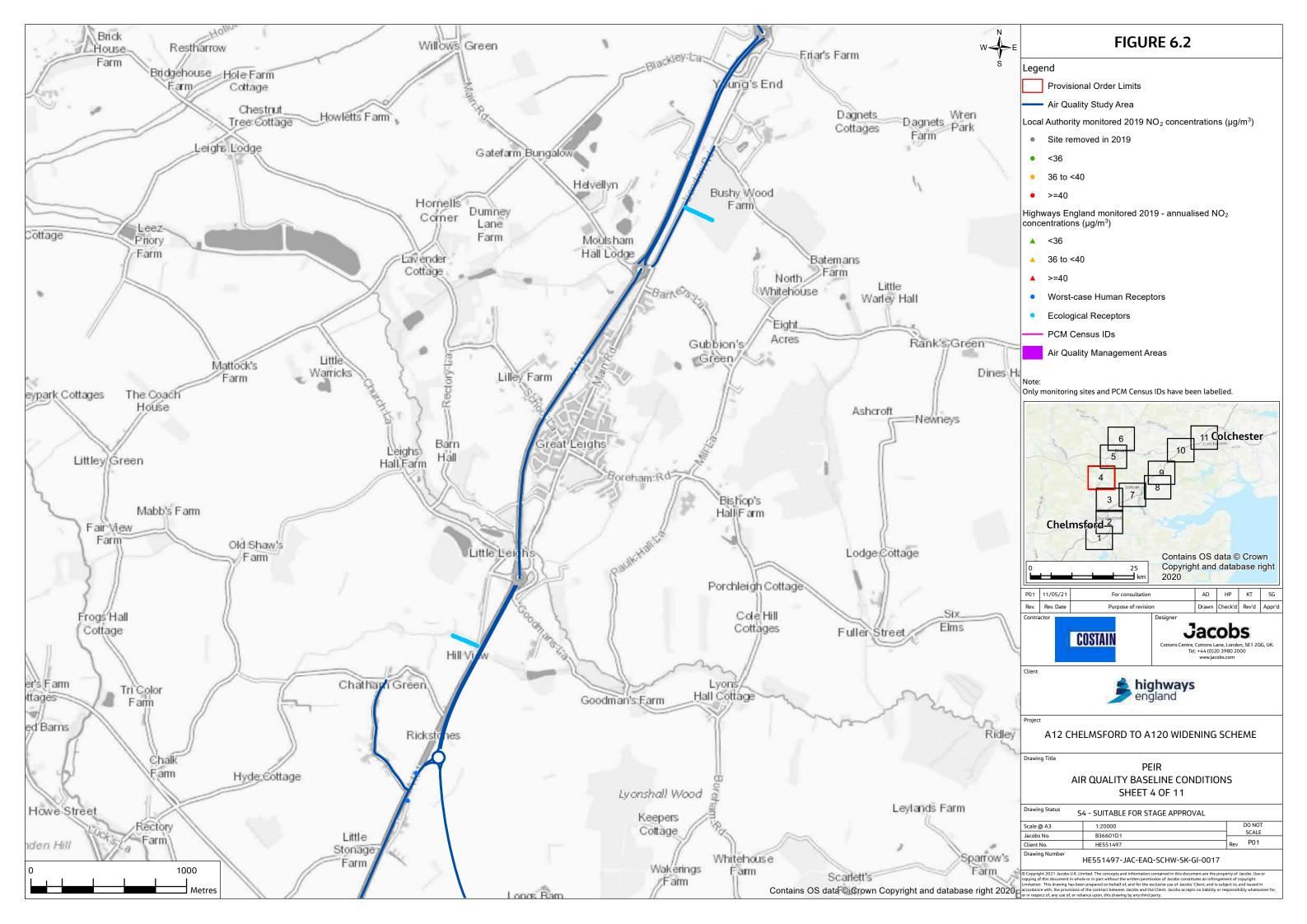
Statutory consultation 2021

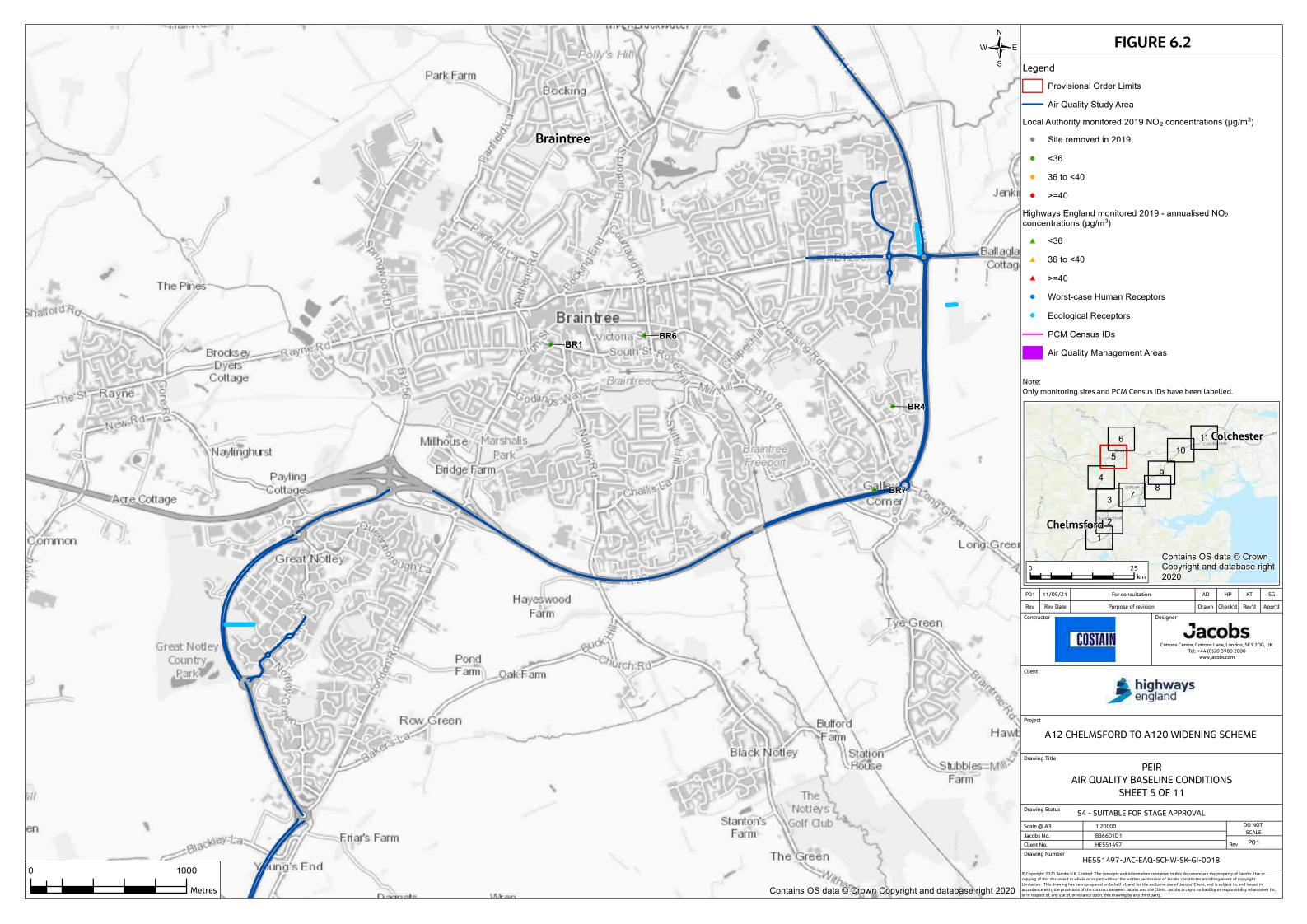


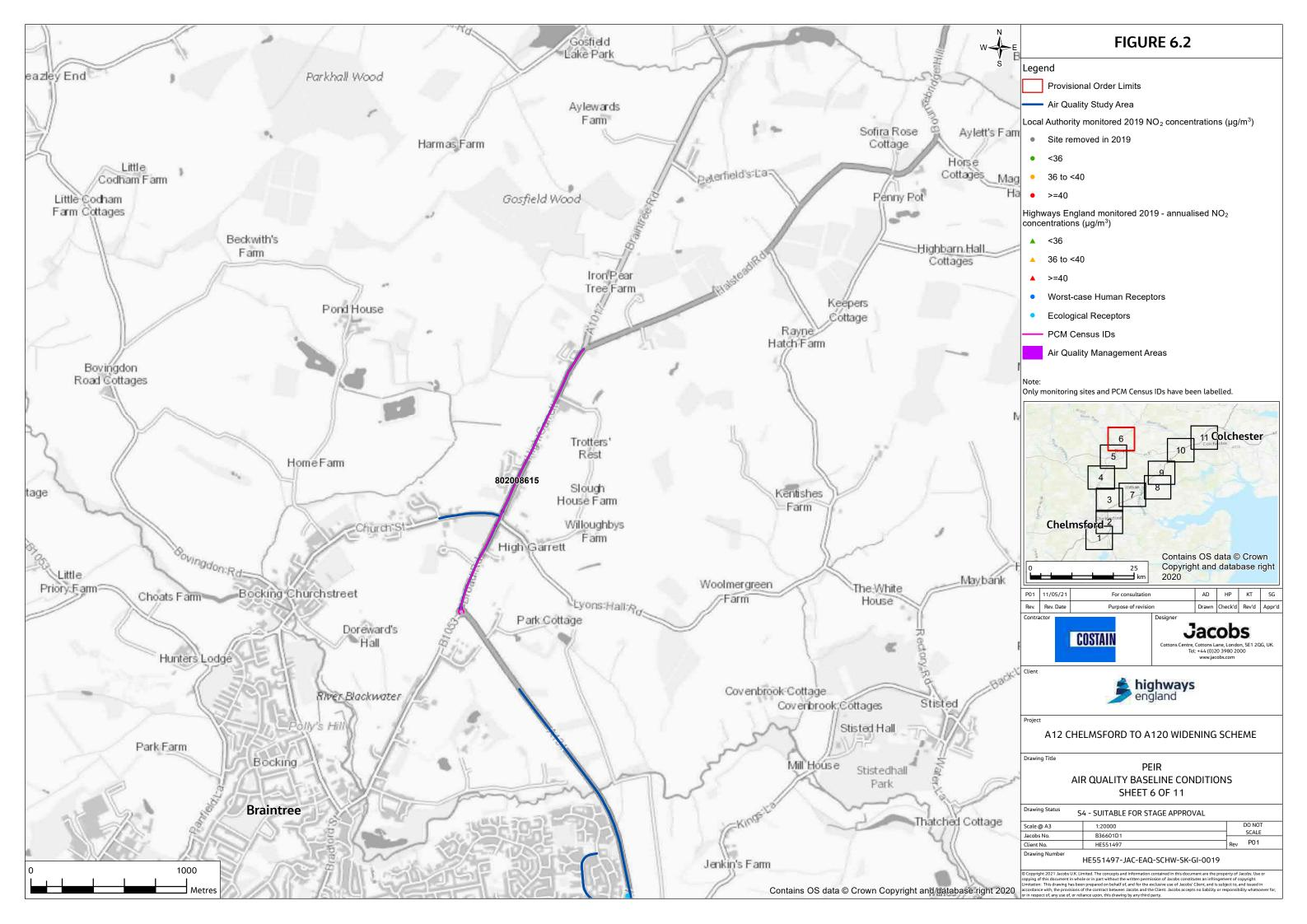


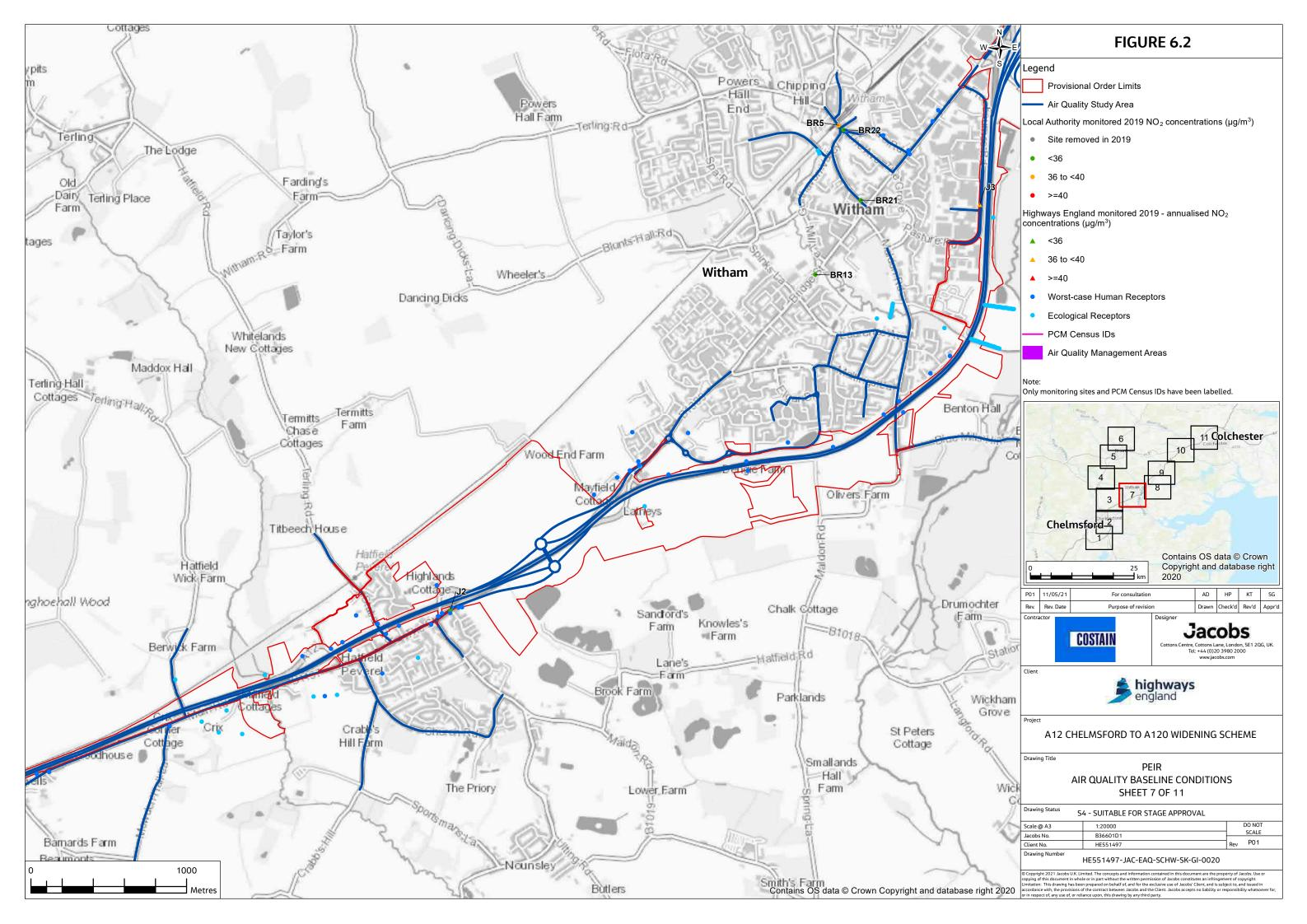


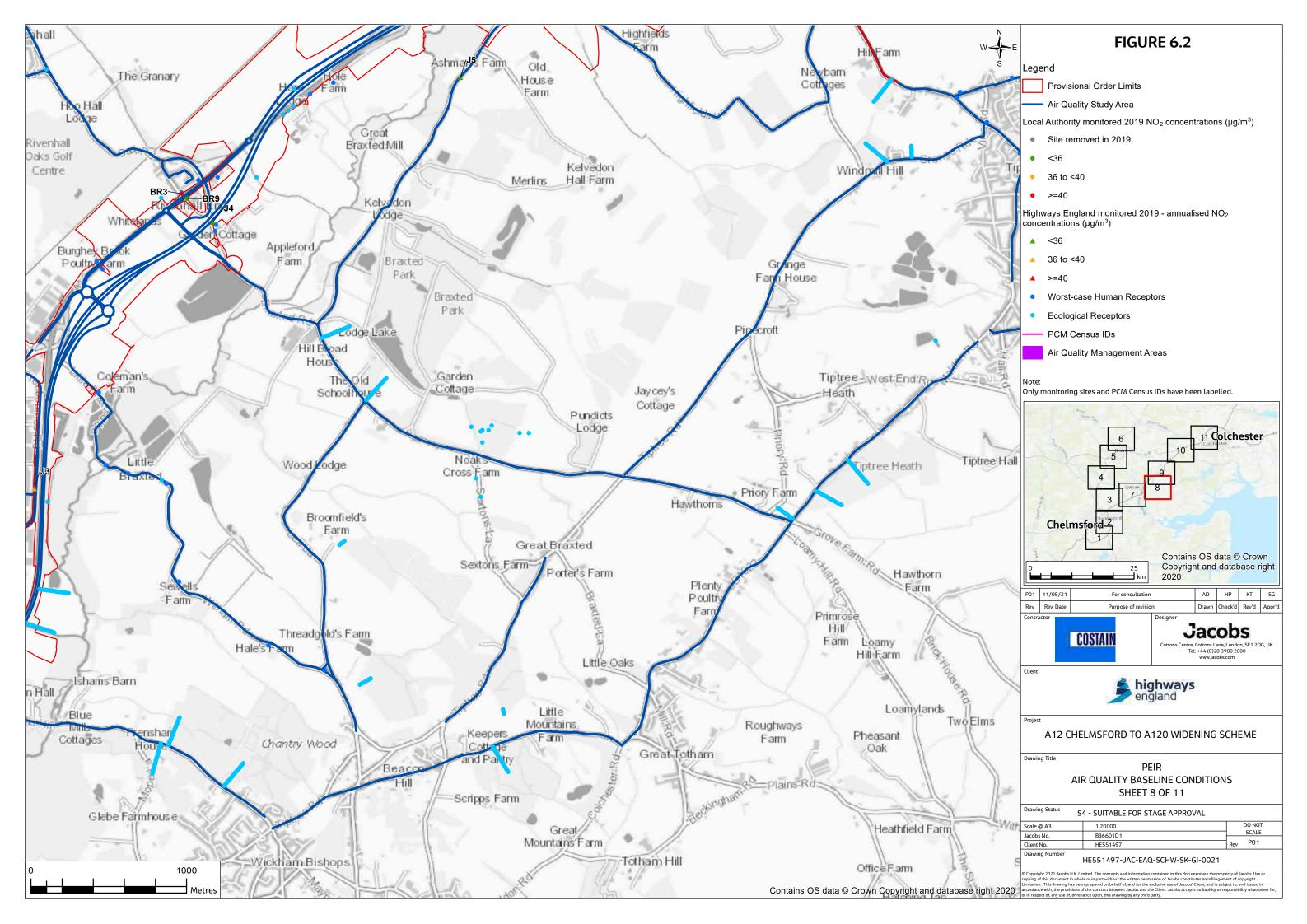


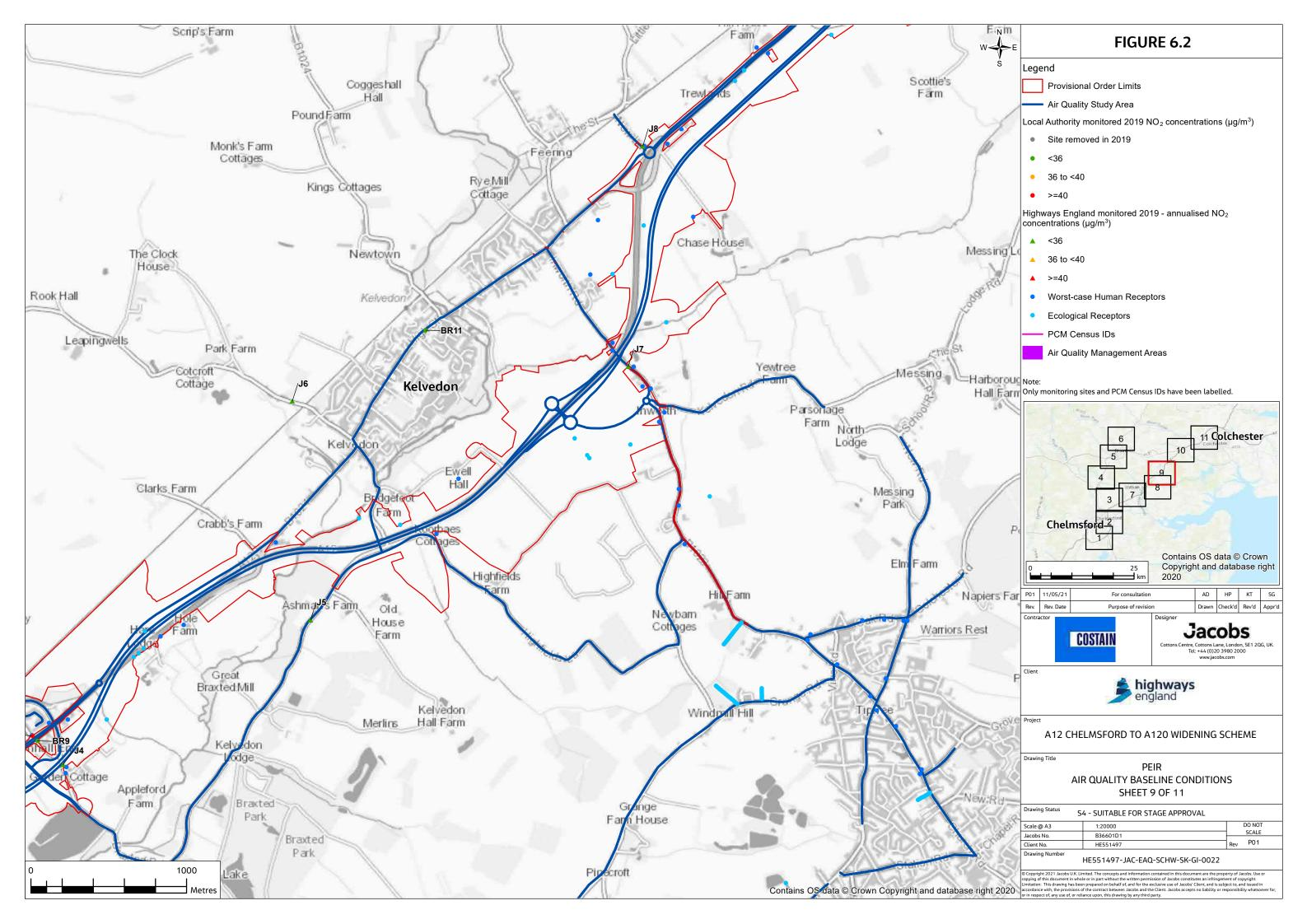


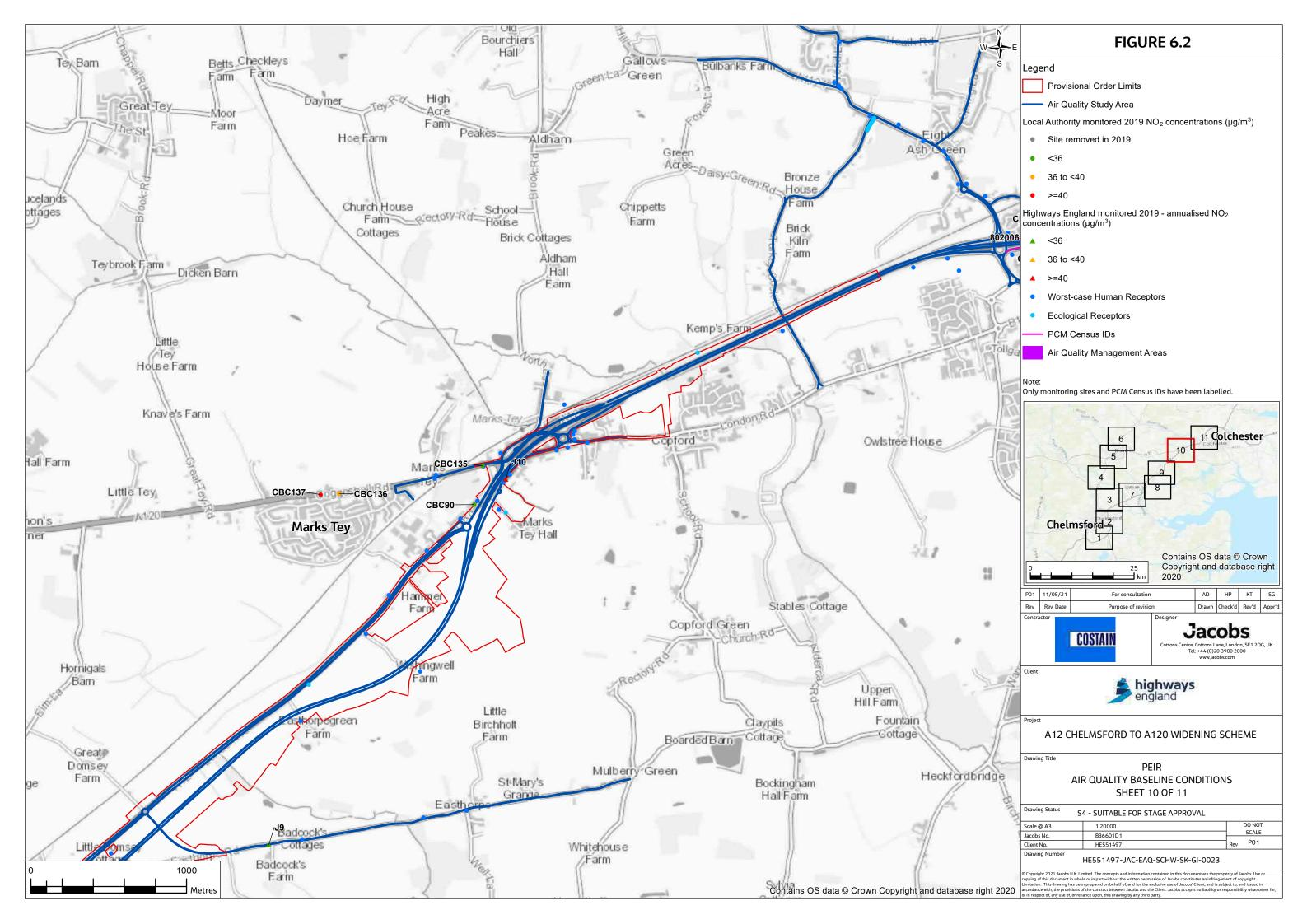


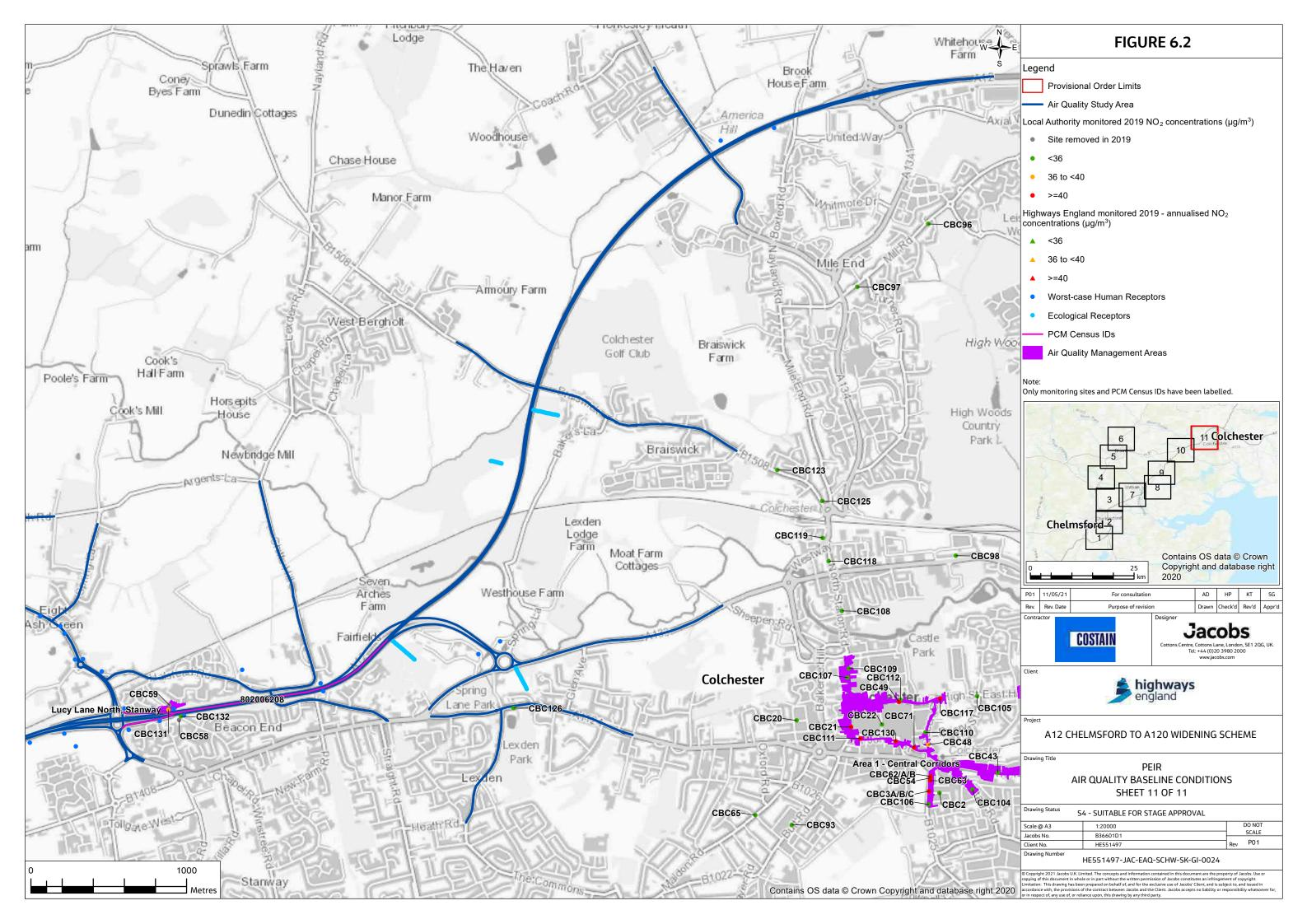


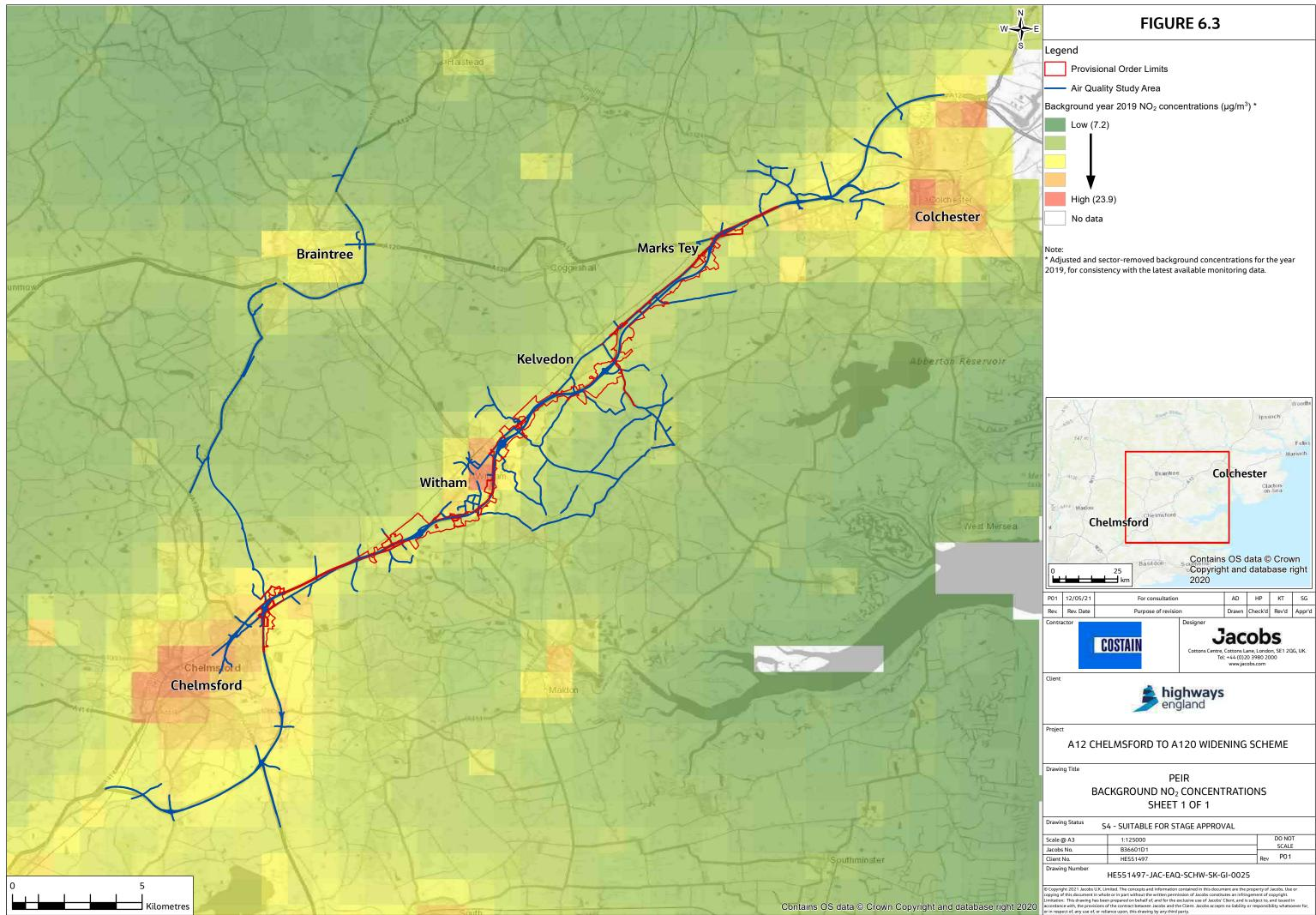


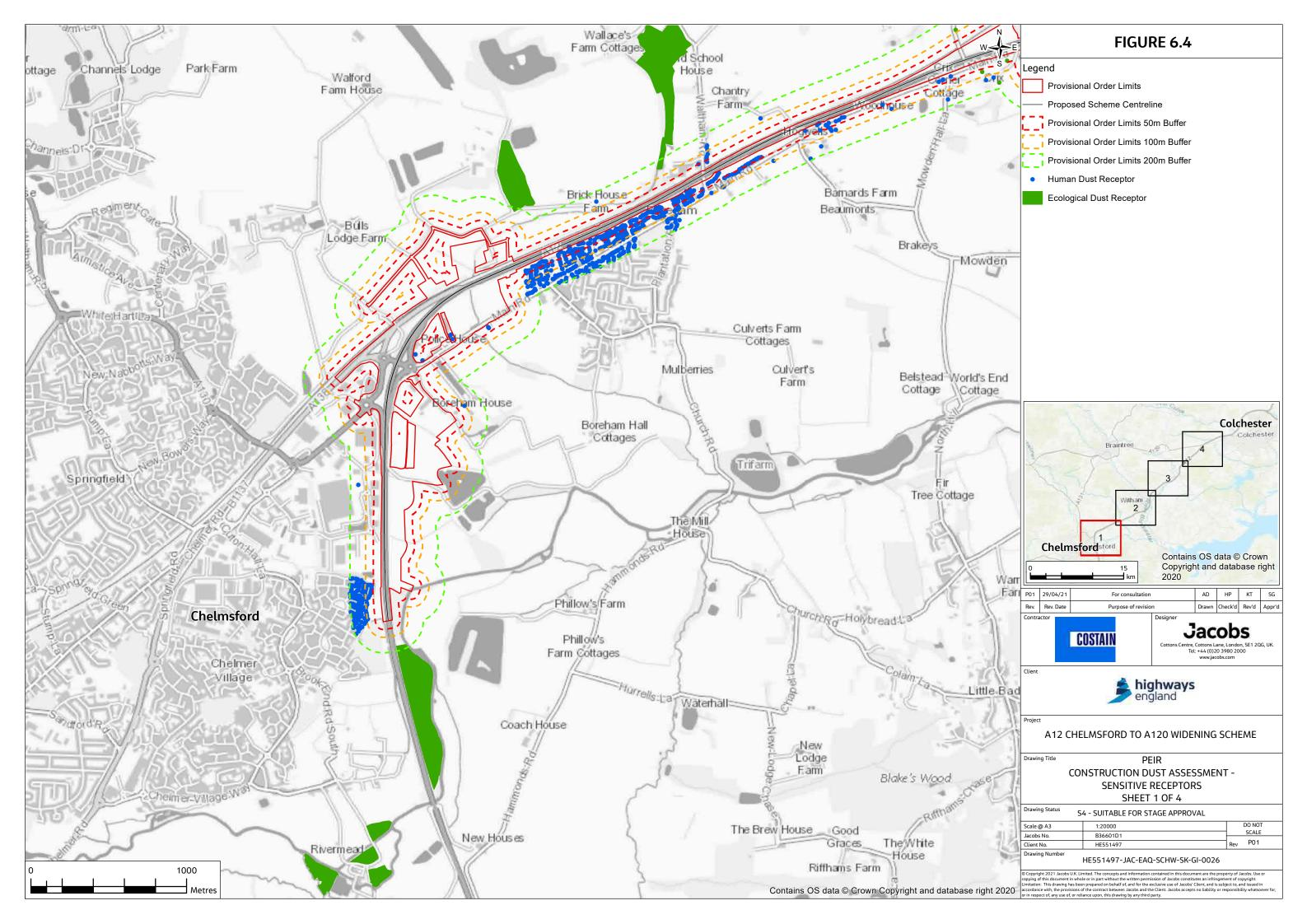


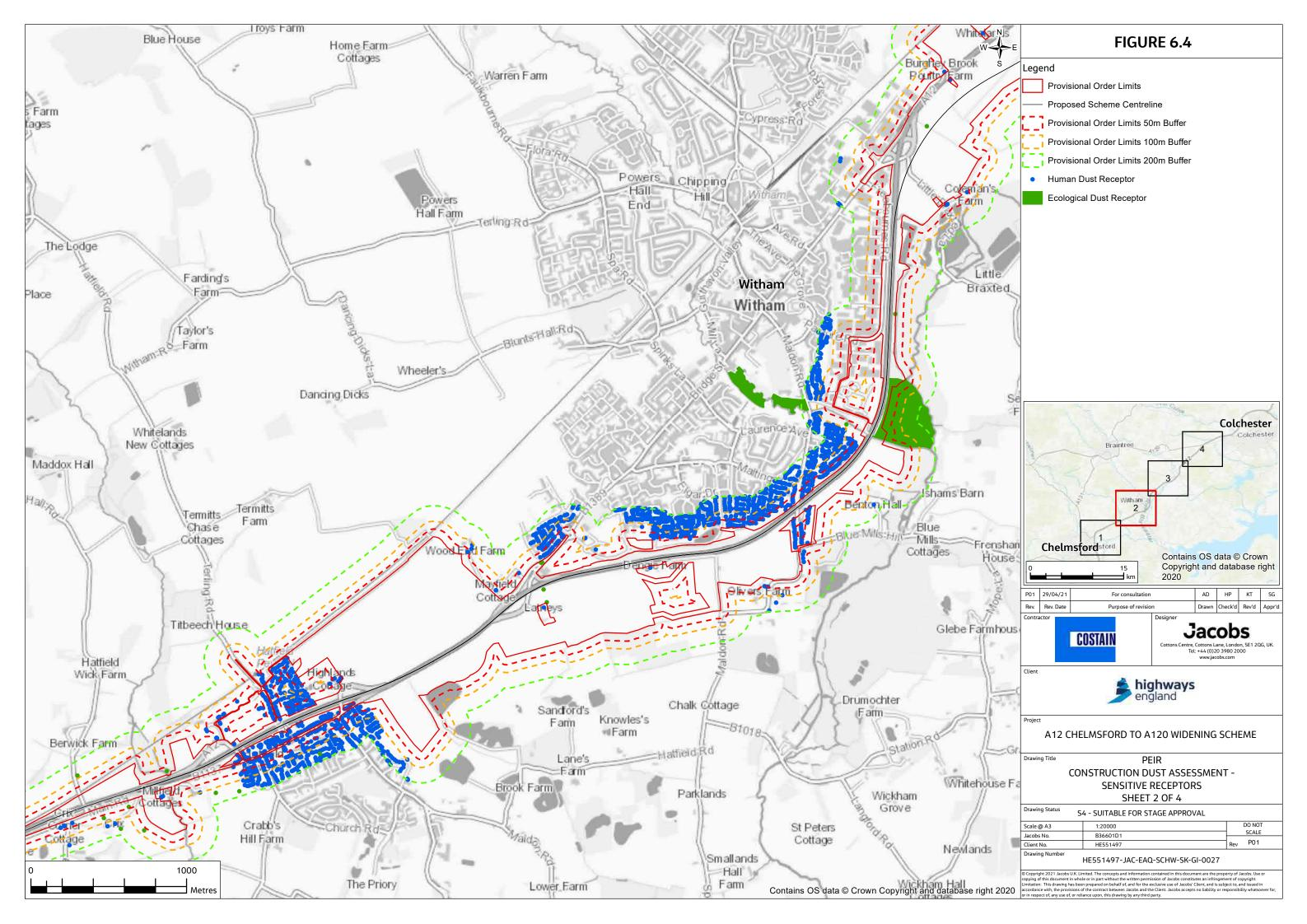


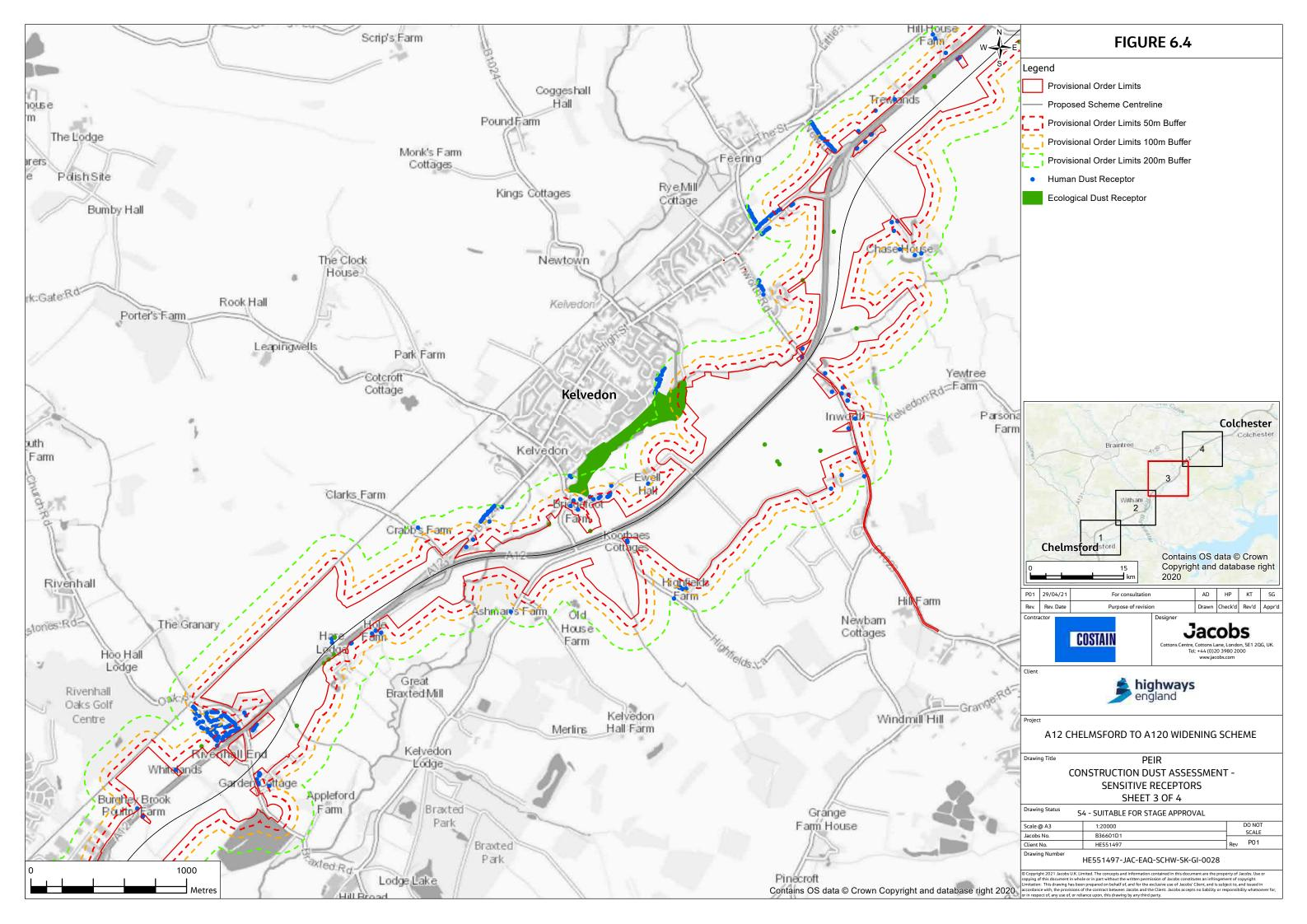


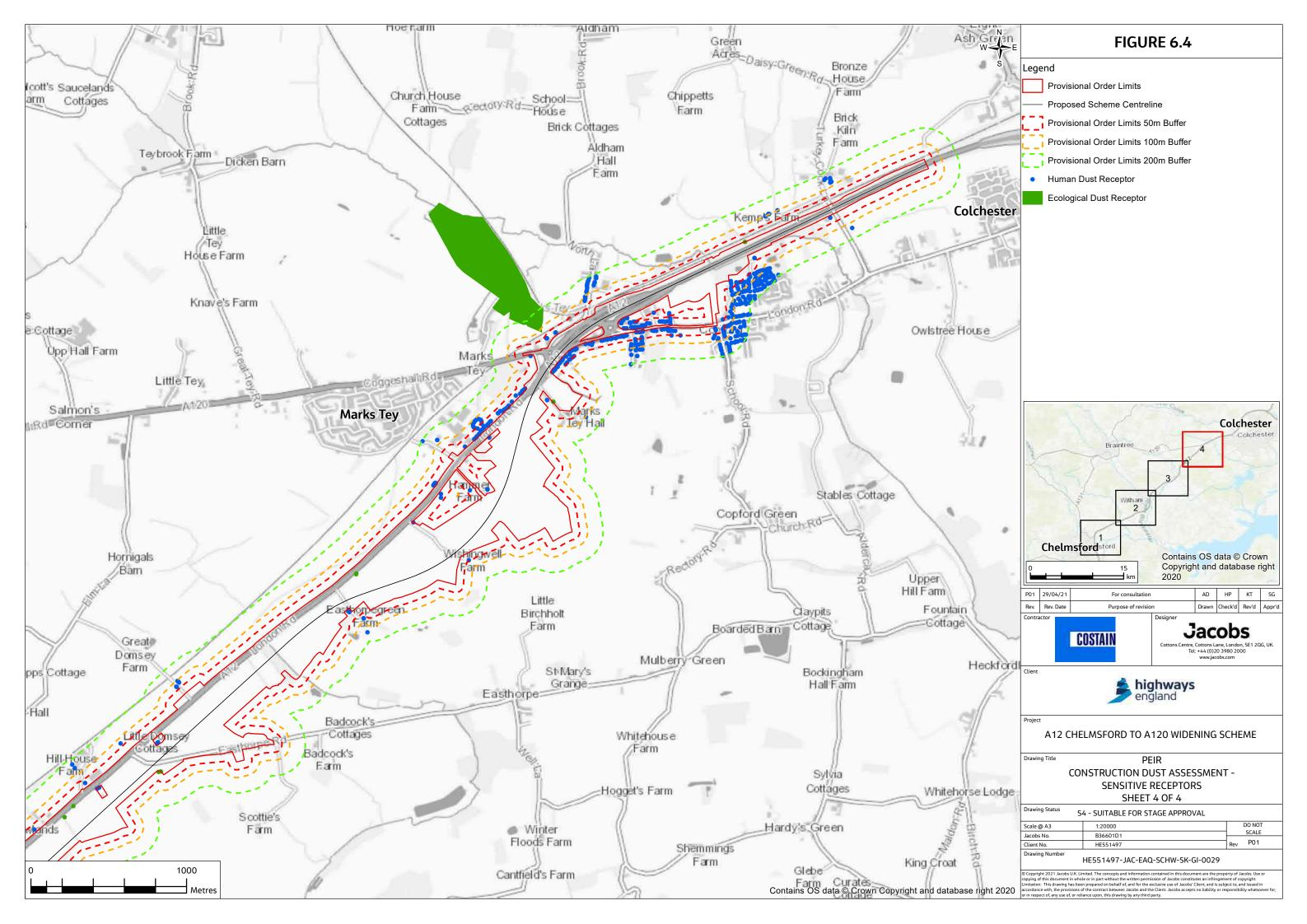


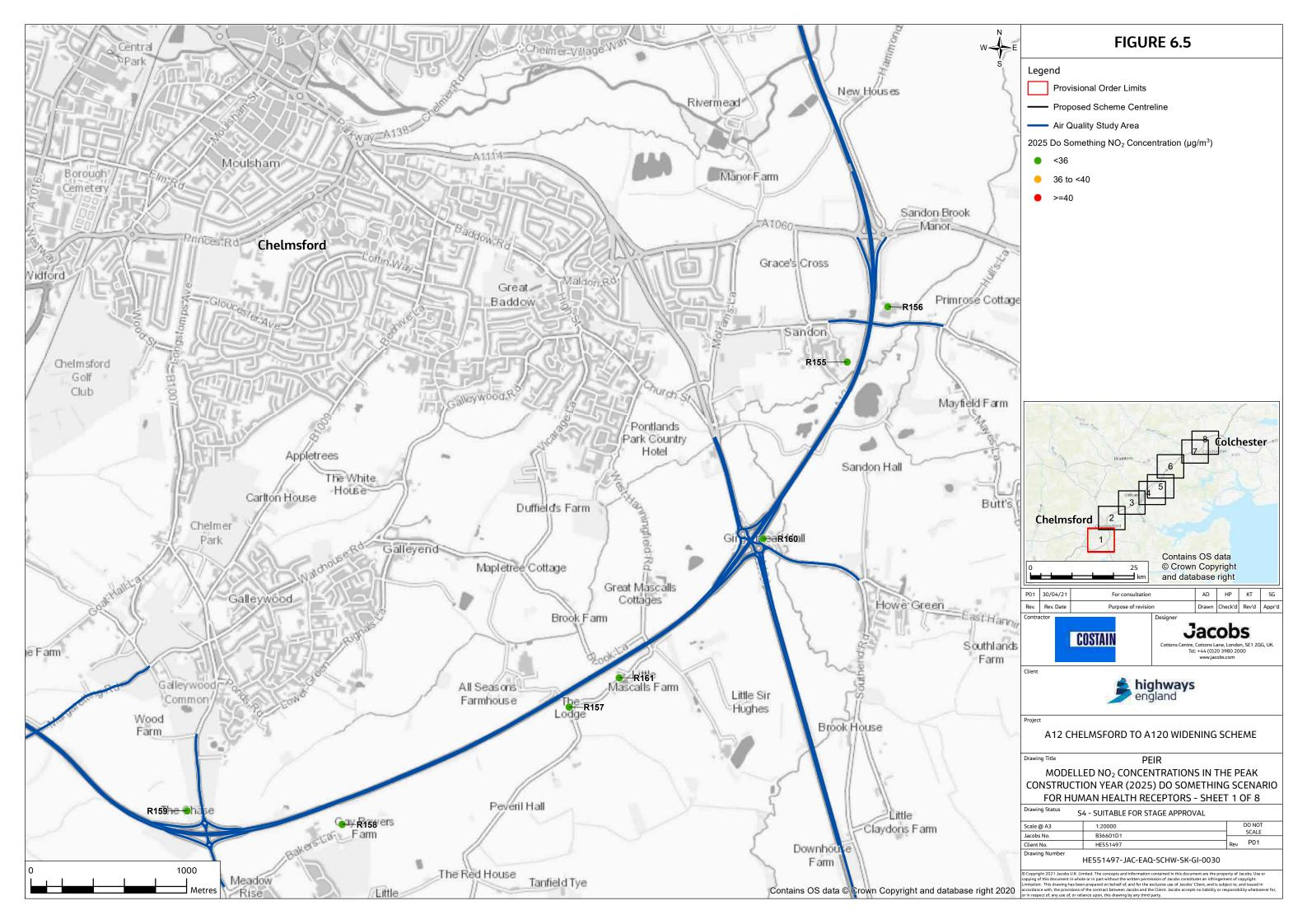


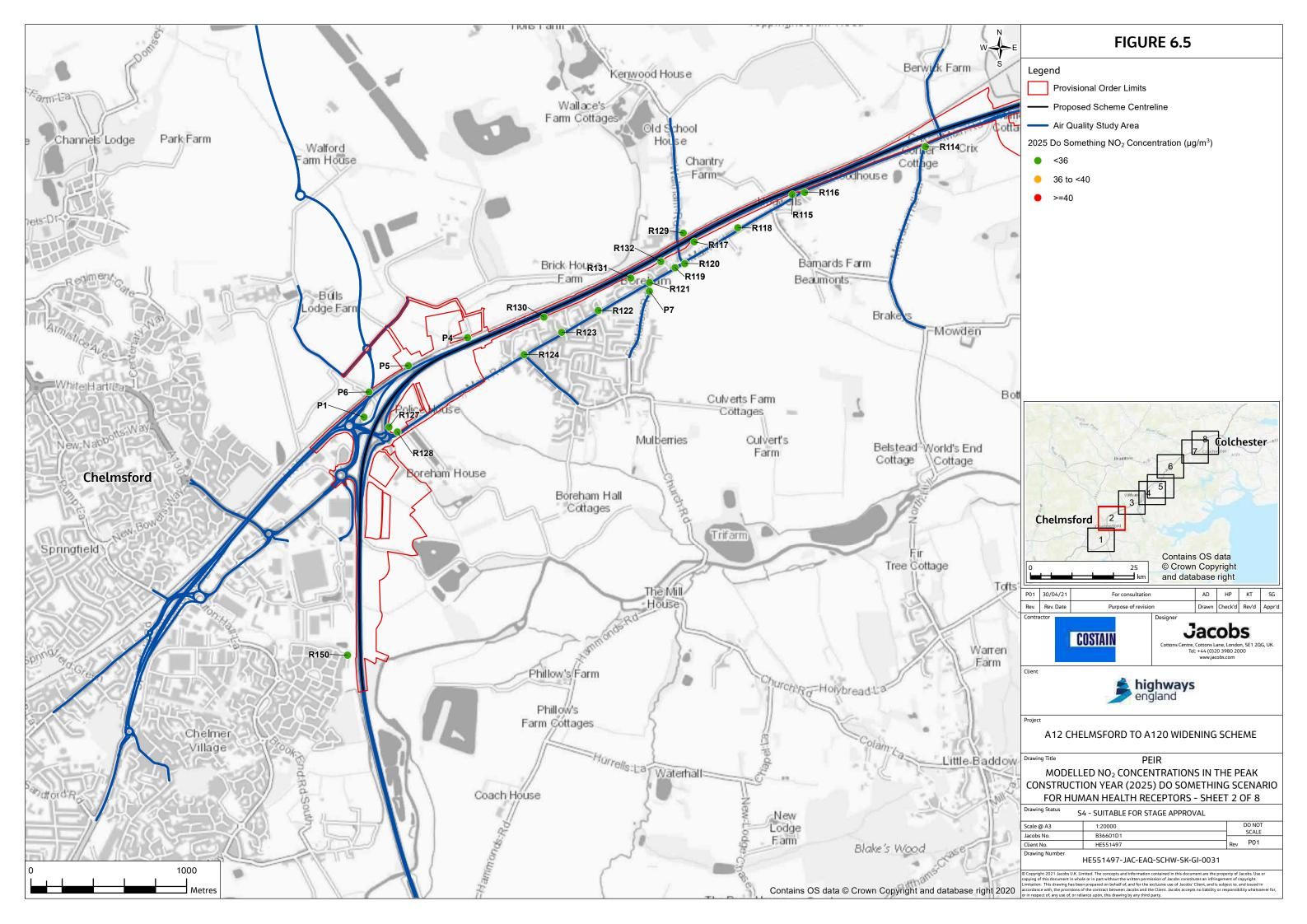


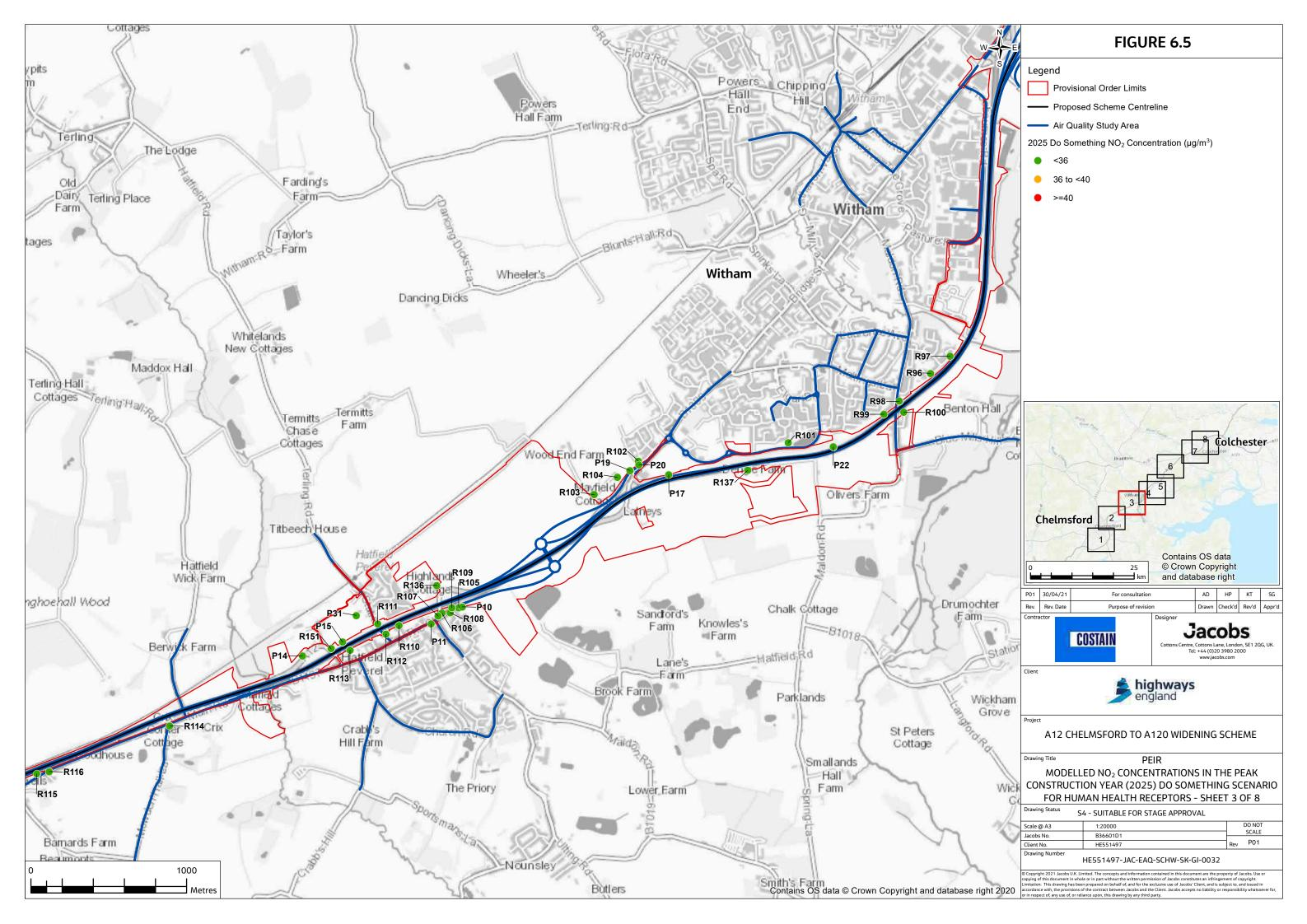


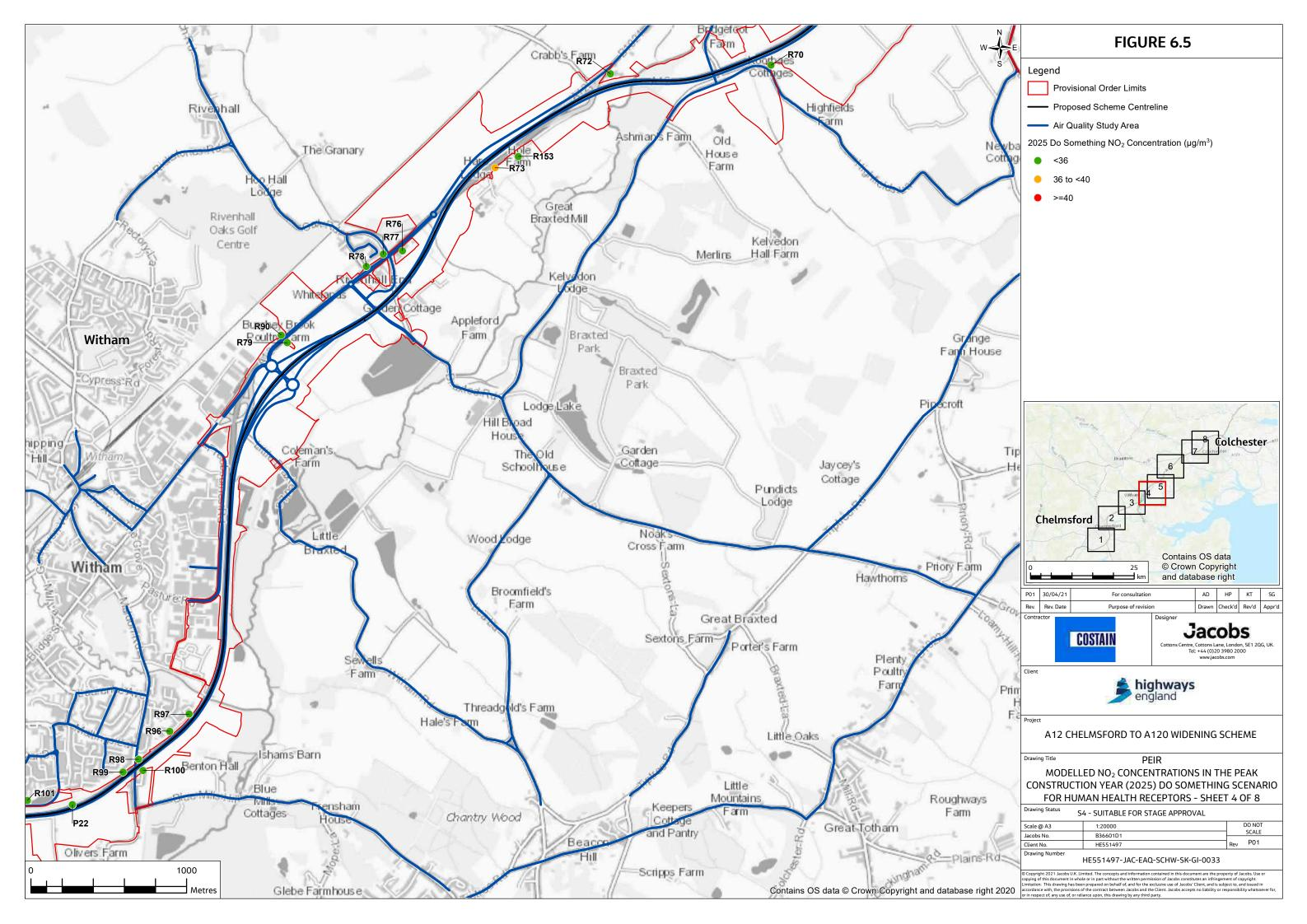


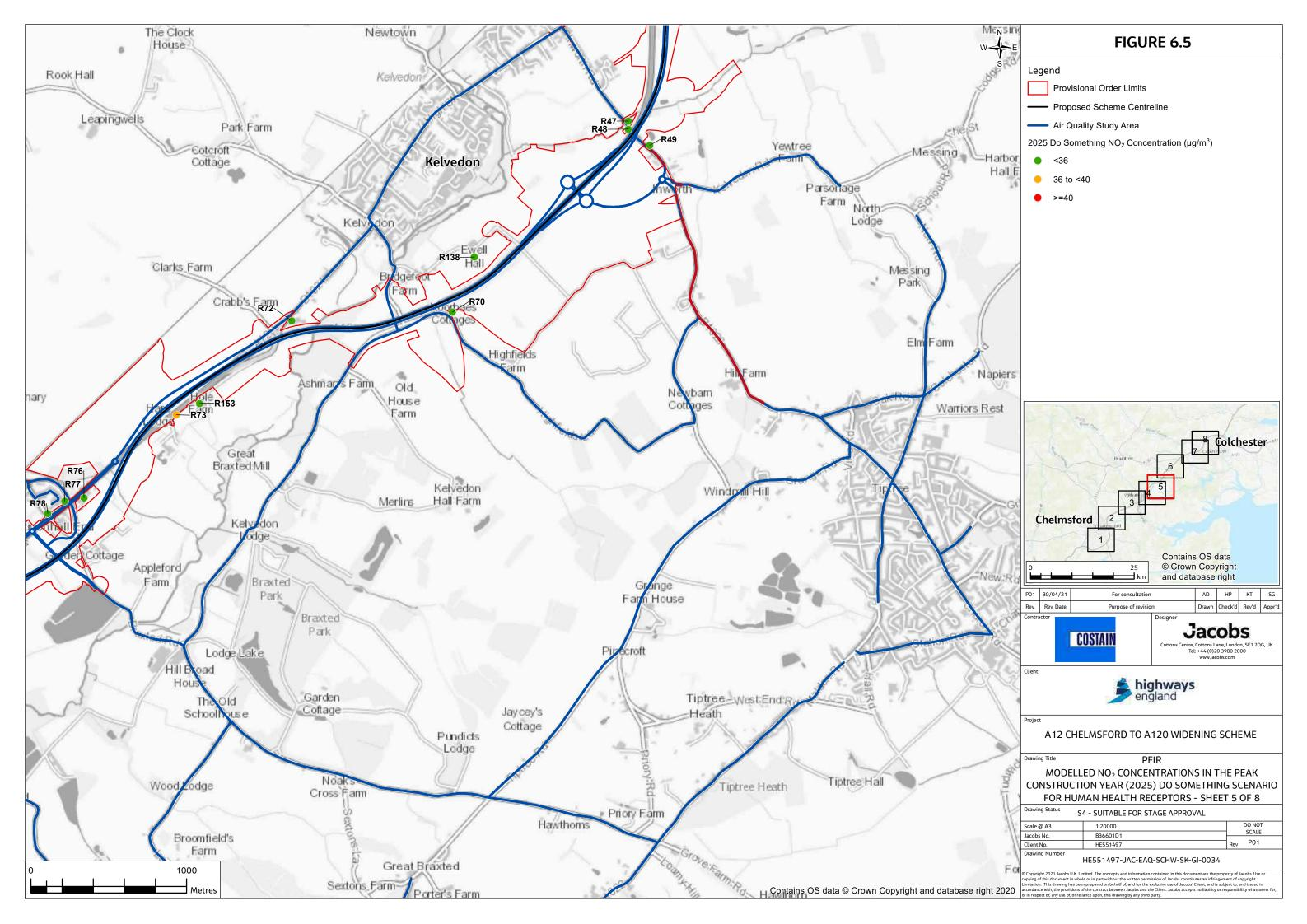


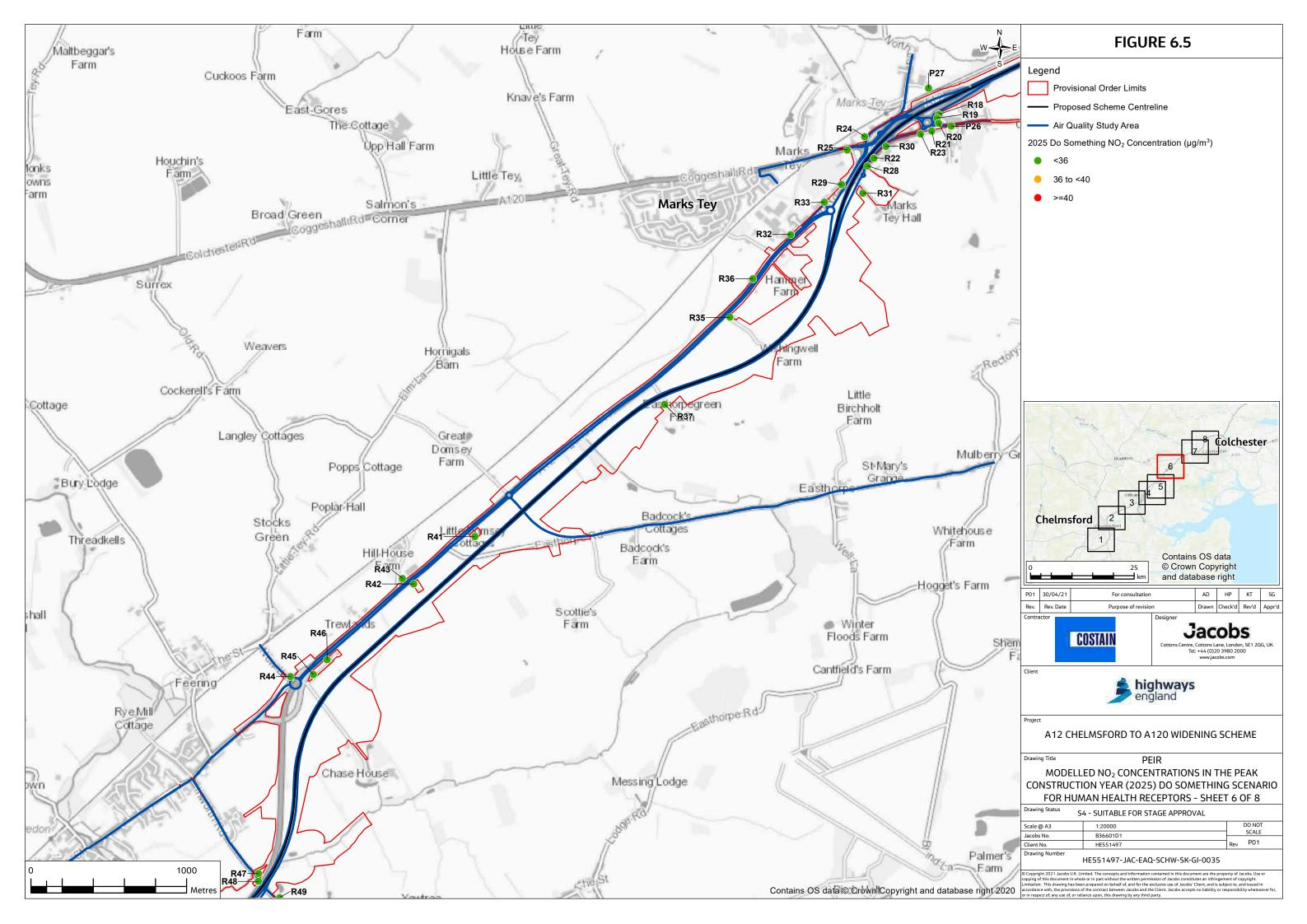


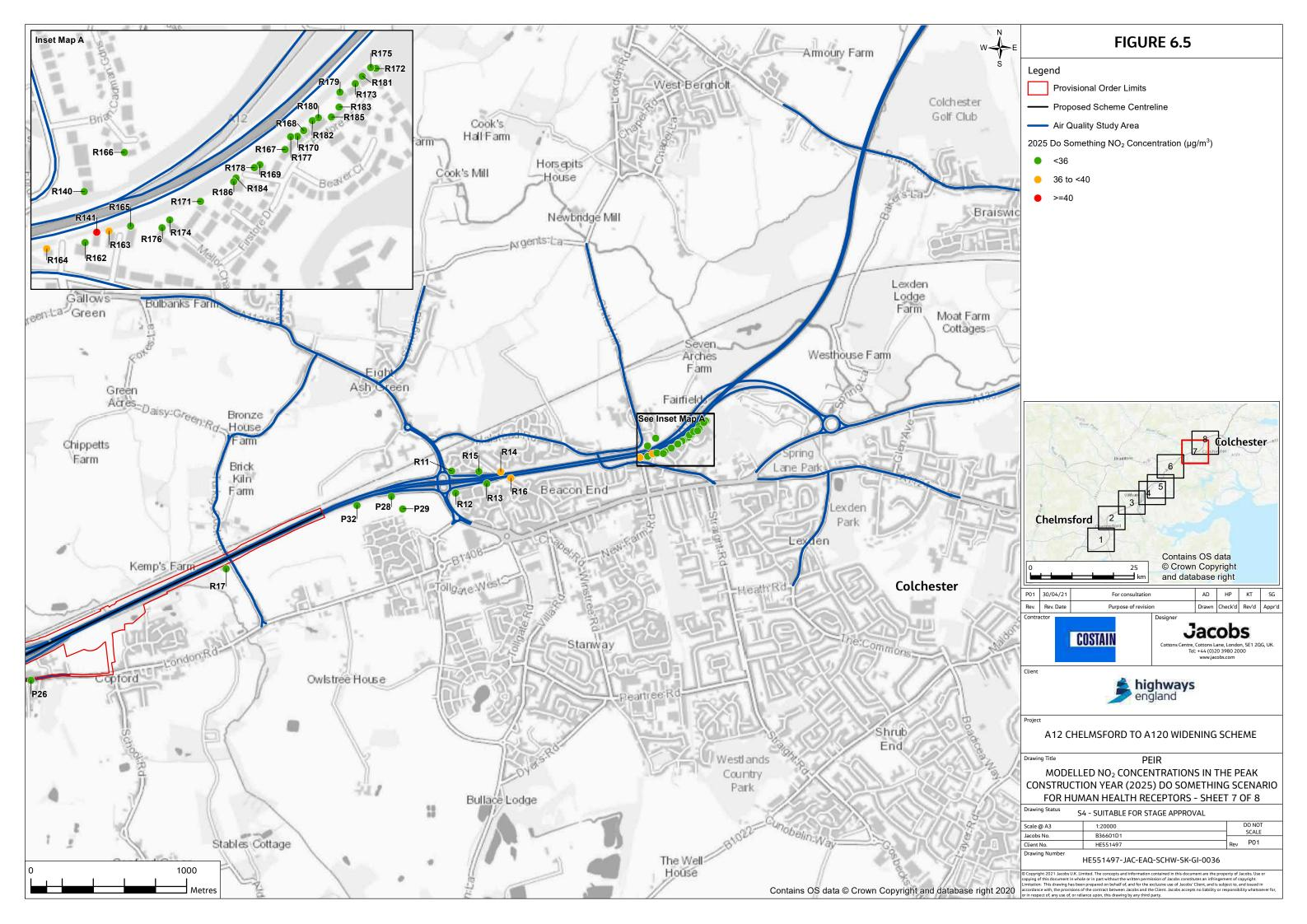


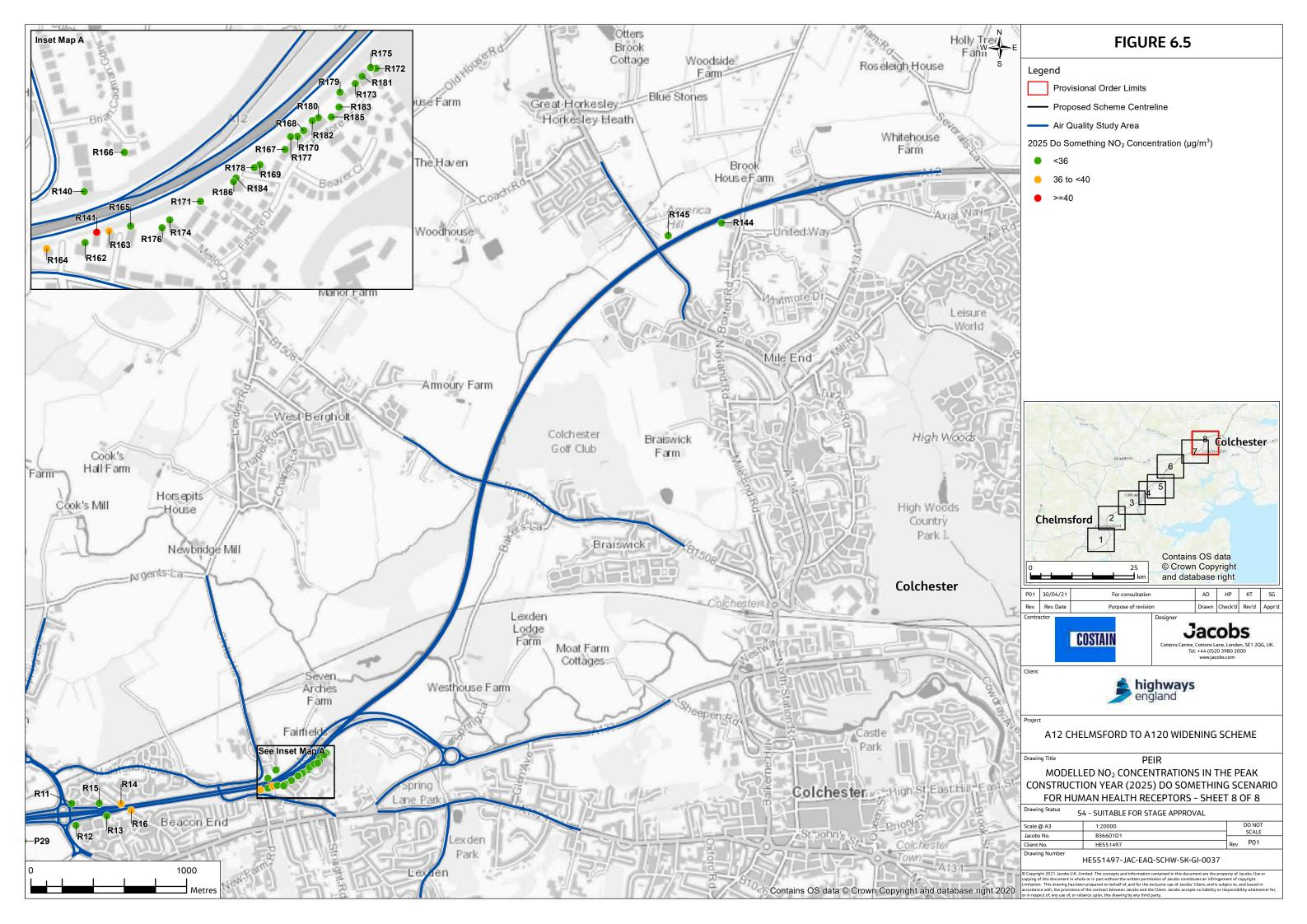


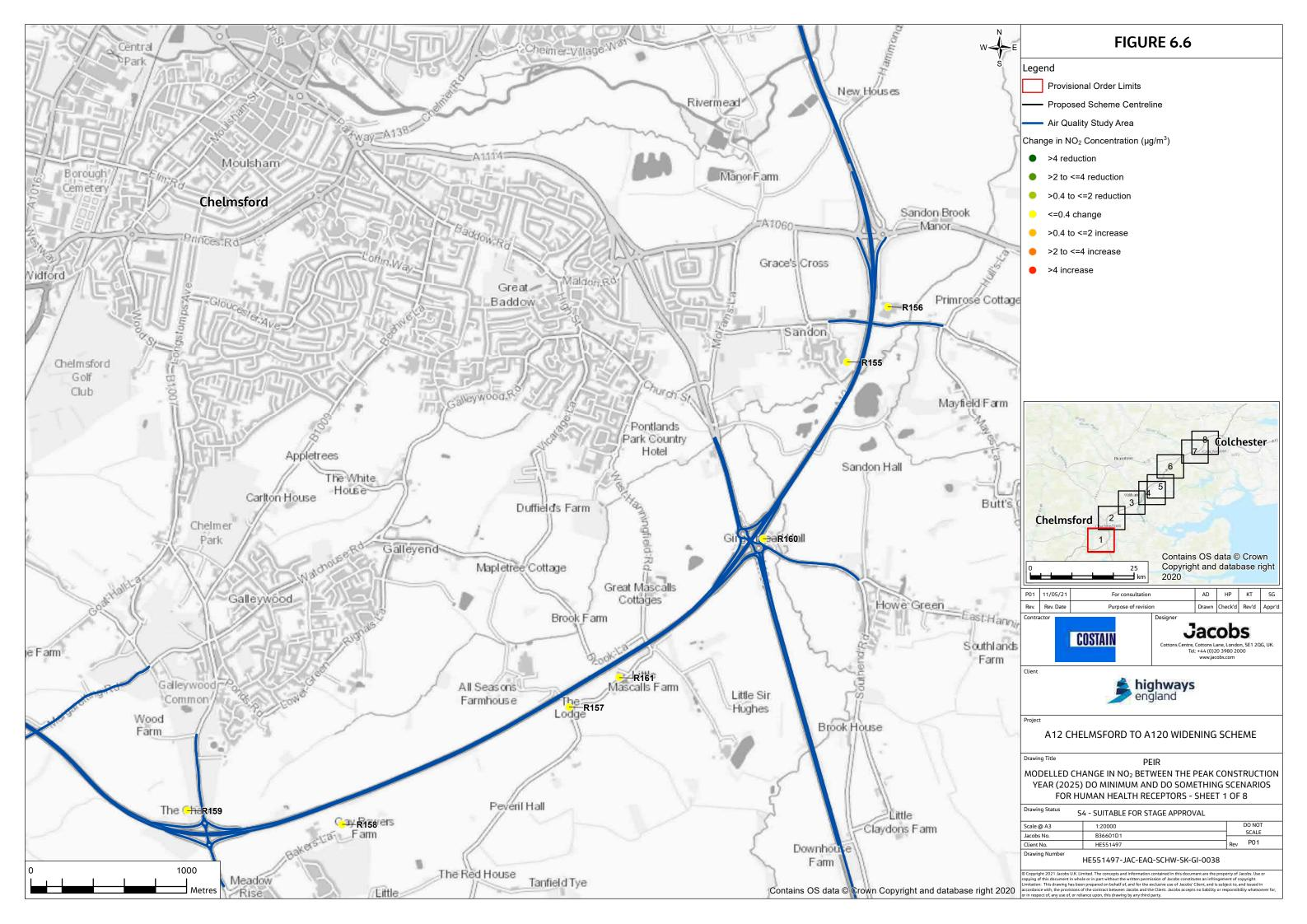


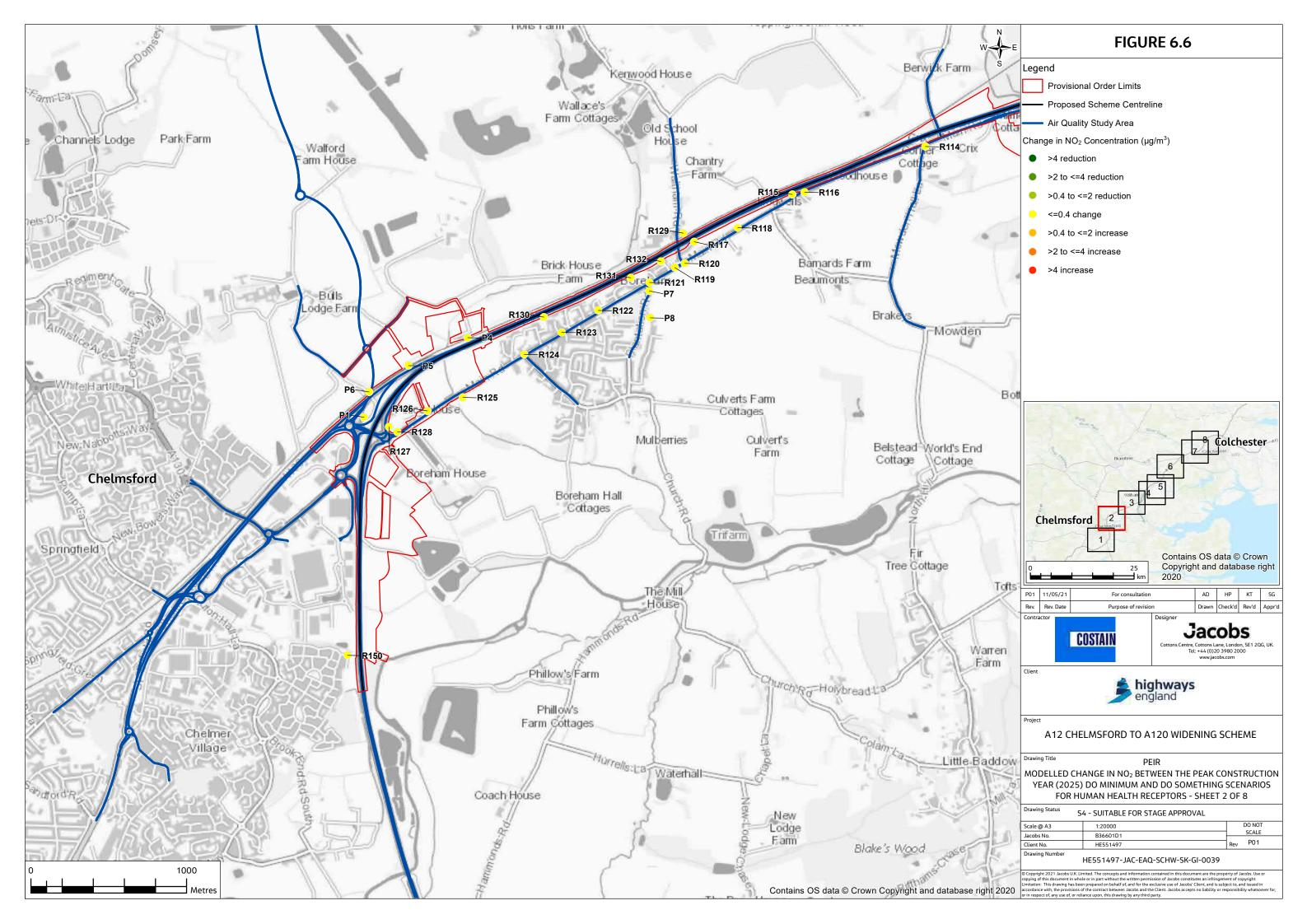


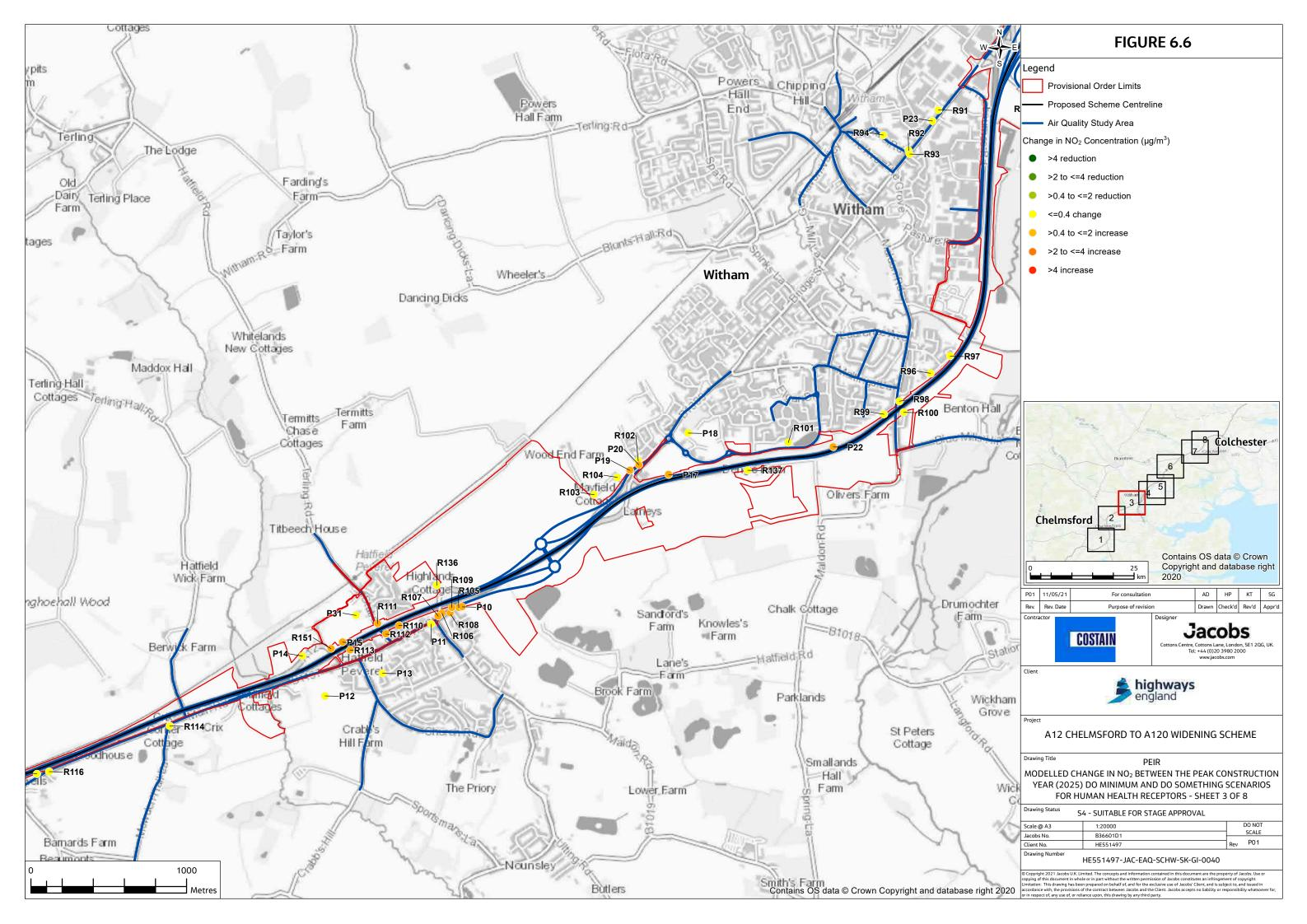


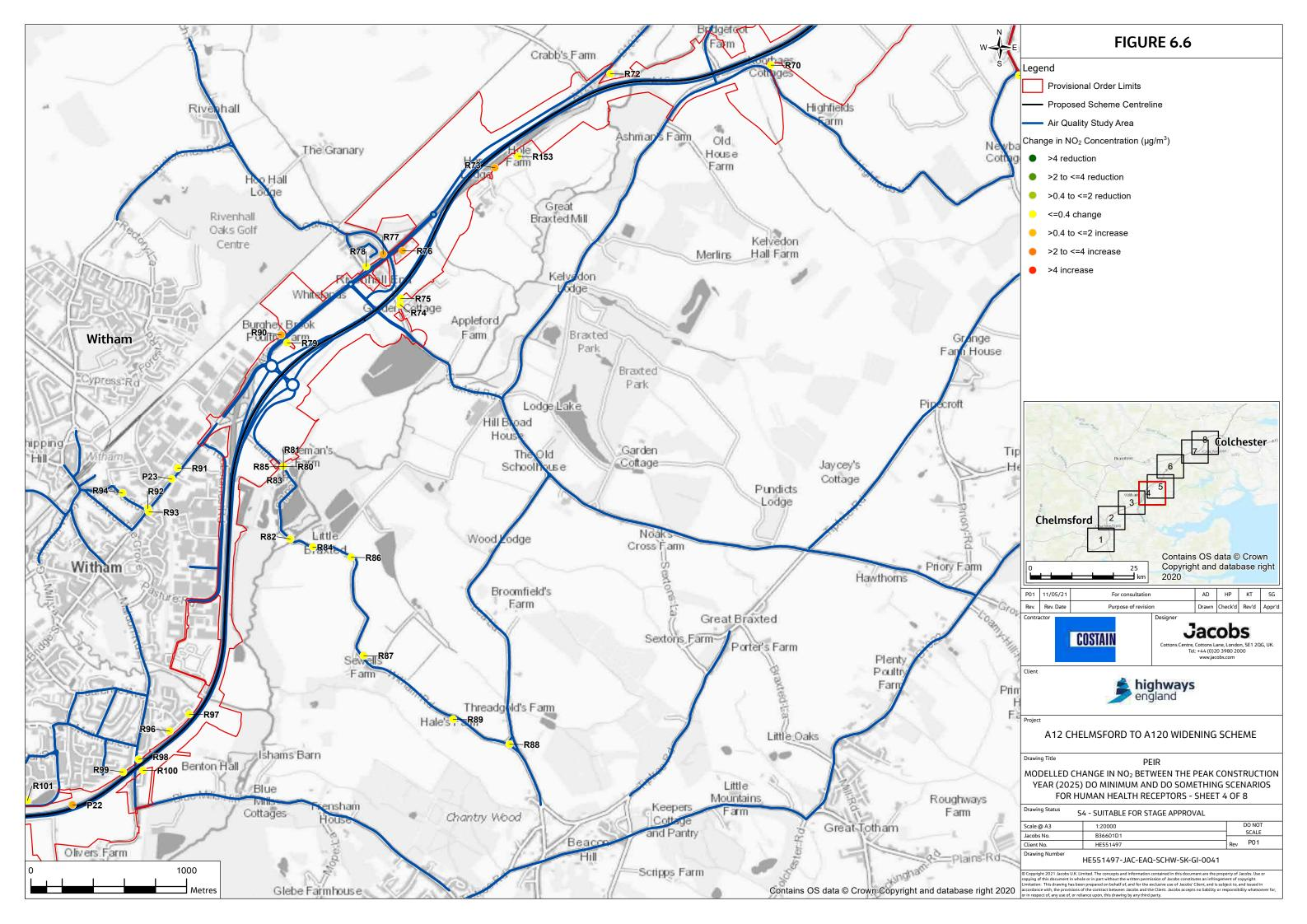


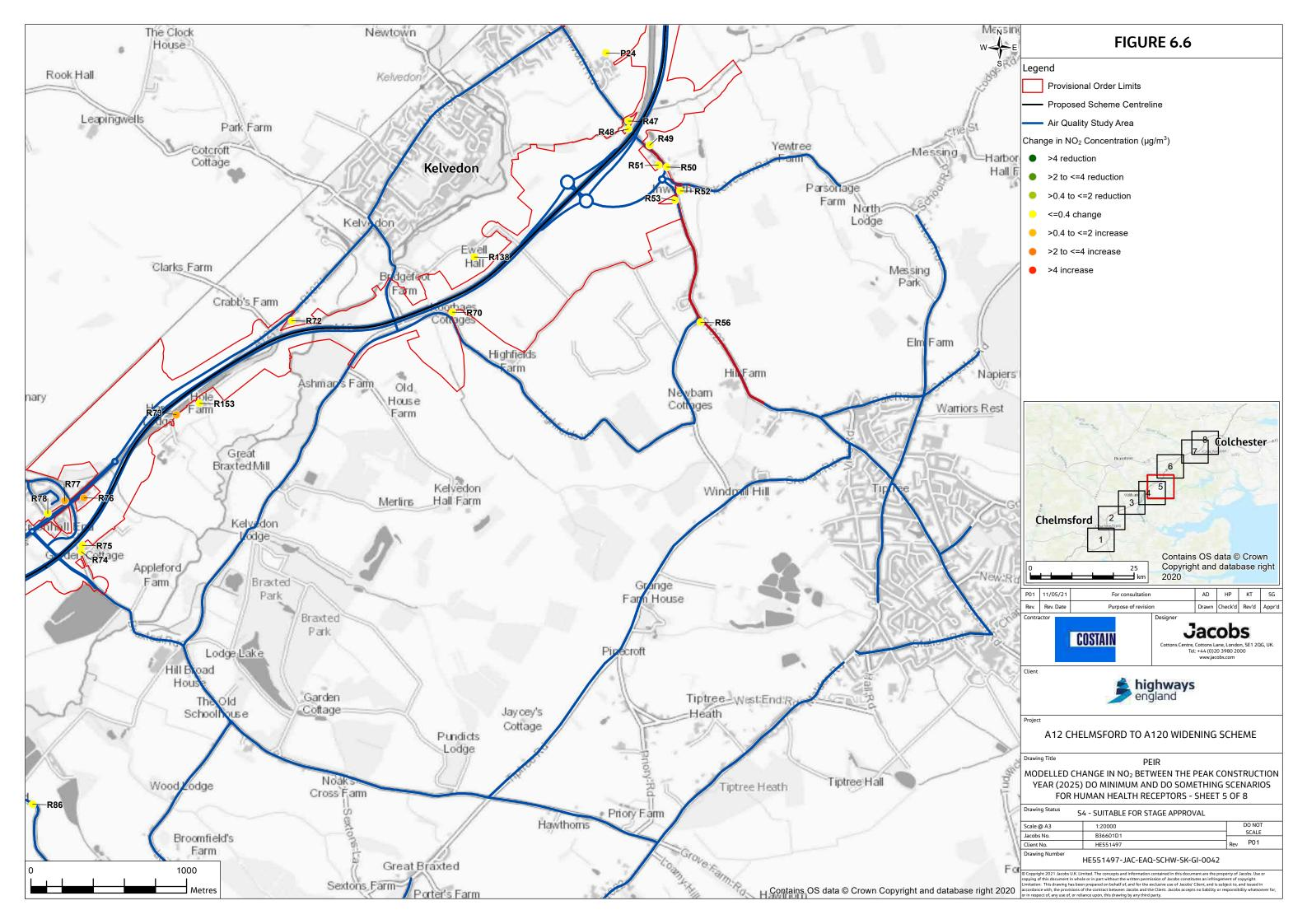


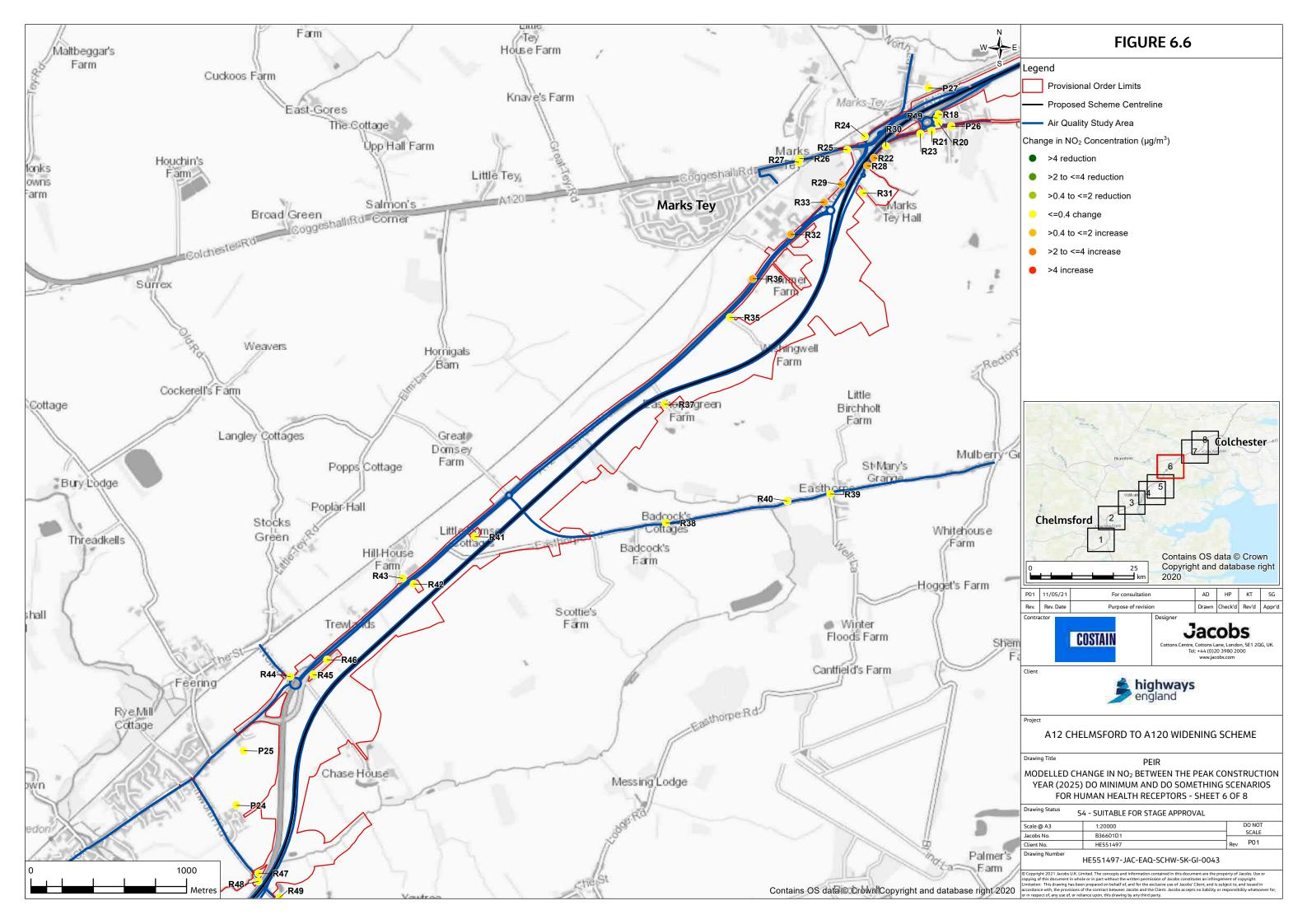


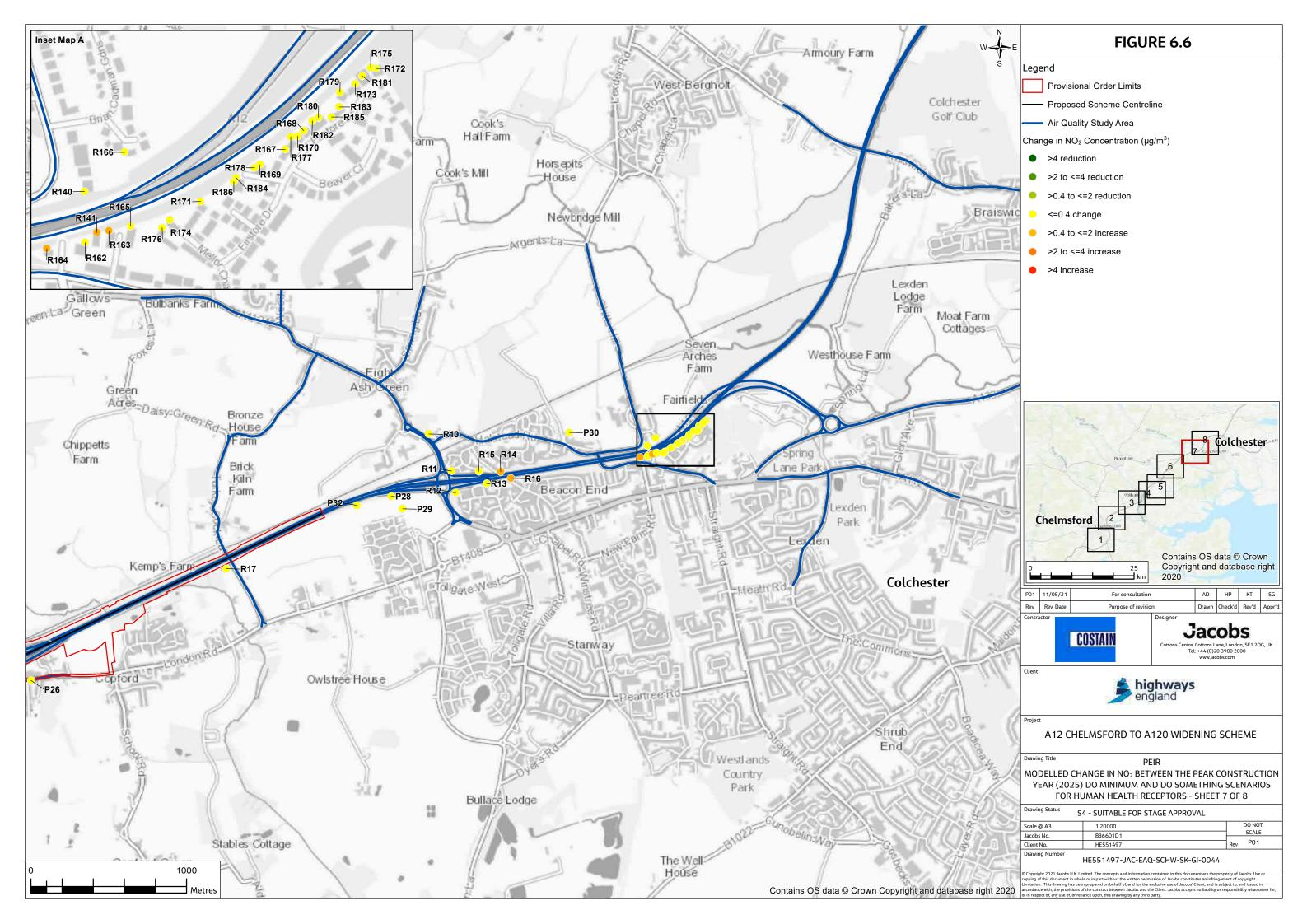












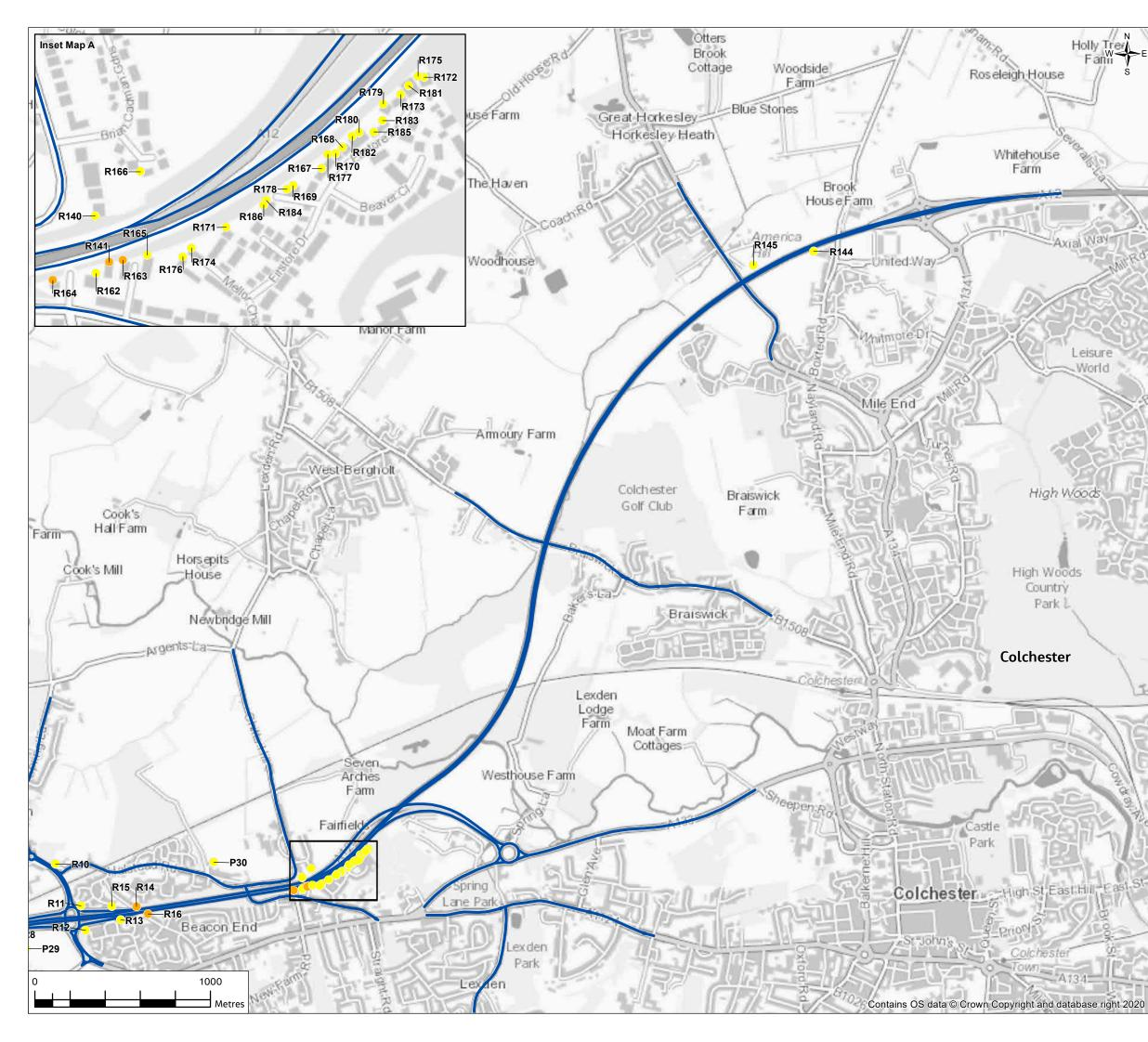
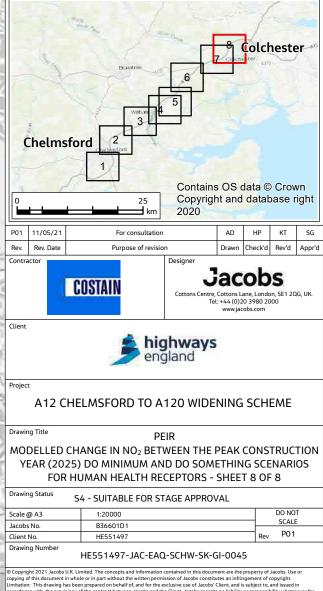
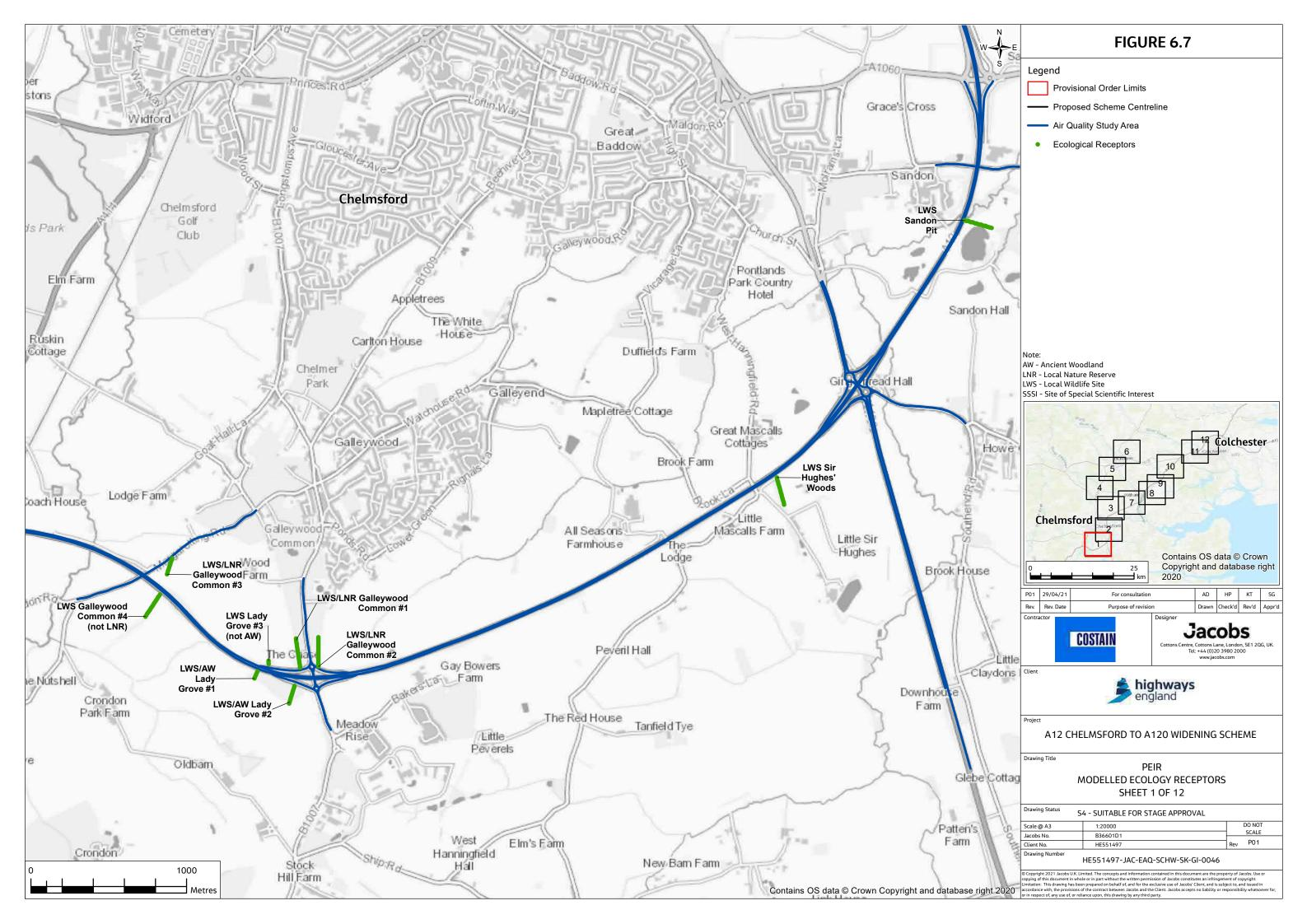


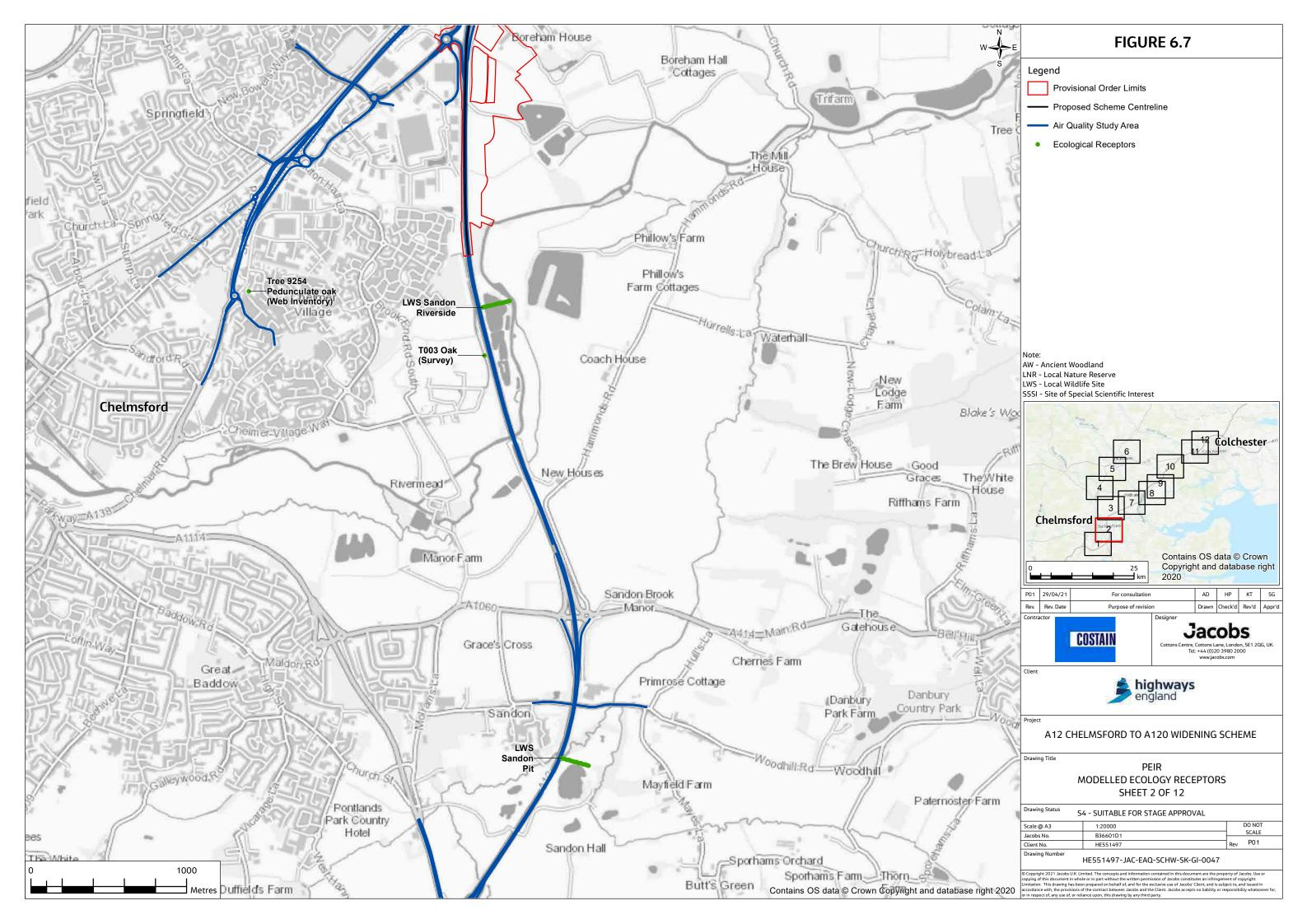
FIGURE 6.6

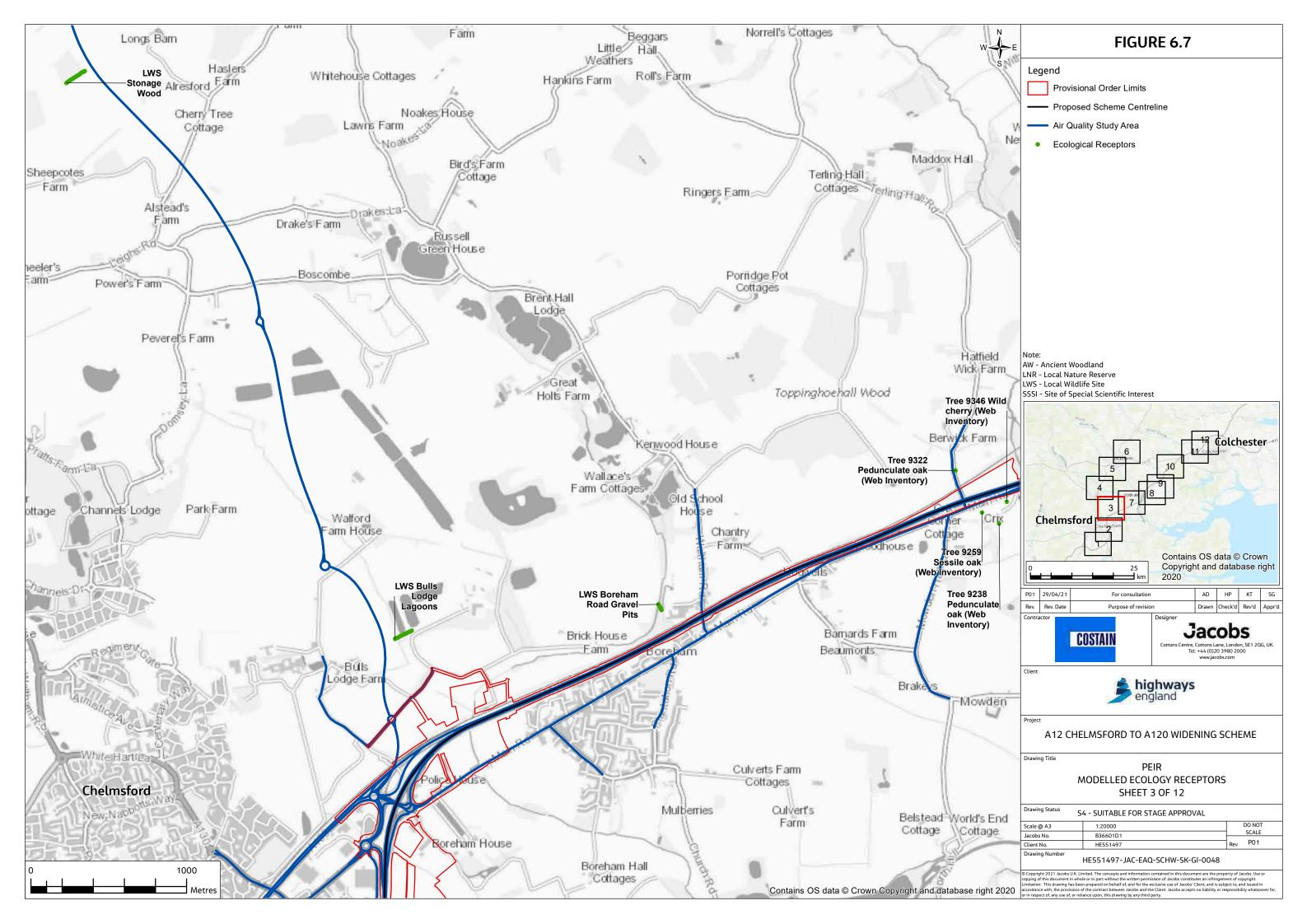
Legend

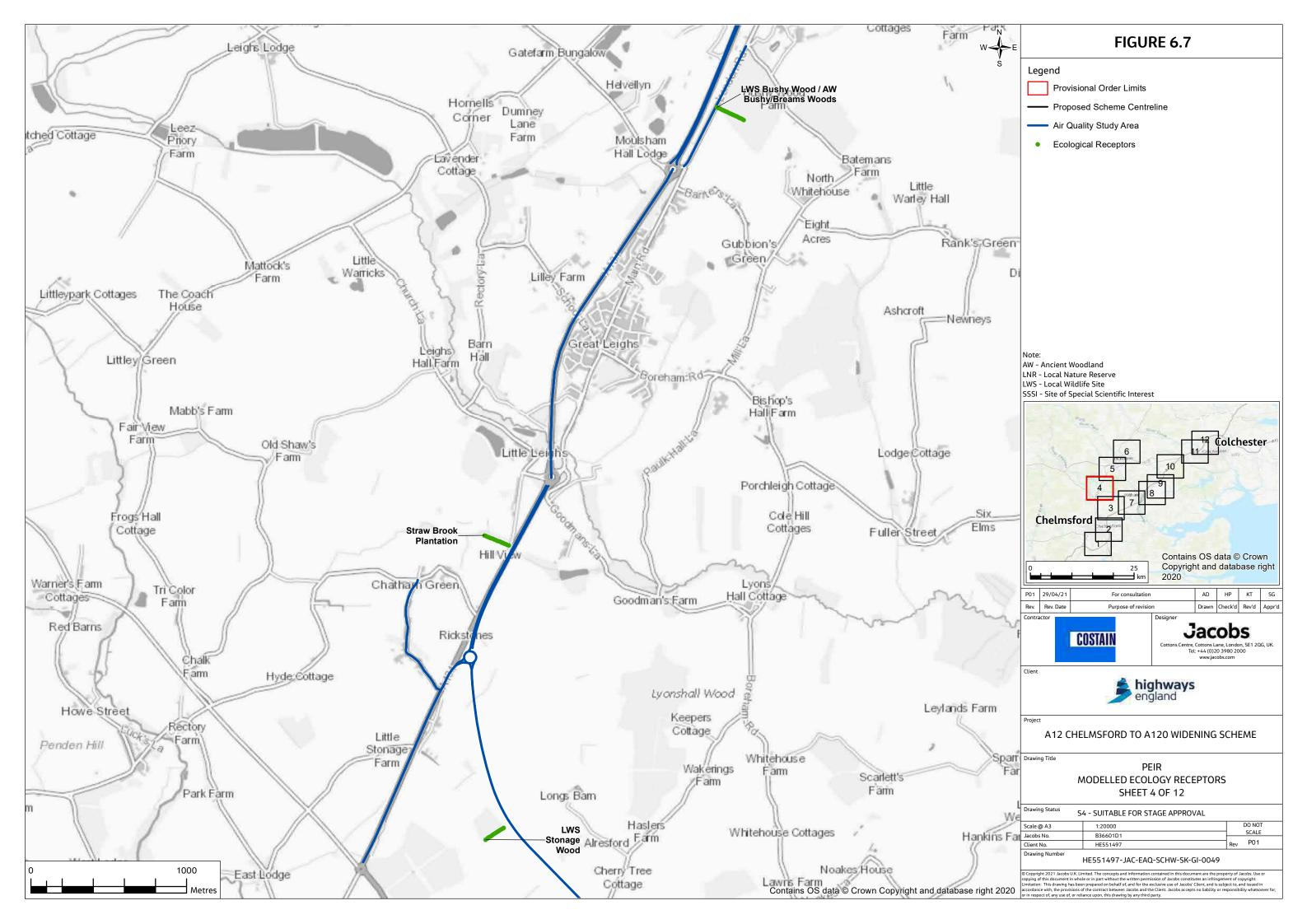
- Provisional Order Limits
- Proposed Scheme Centreline
- Air Quality Study Area
- Change in NO₂ Concentration (µg/m³)
- >4 reduction
- >2 to <=4 reduction</p>
 - >0.4 to <=2 reduction
 - <=0.4 change
- >0.4 to <=2 increase</p>
- >2 to <=4 increase
- >4 increase

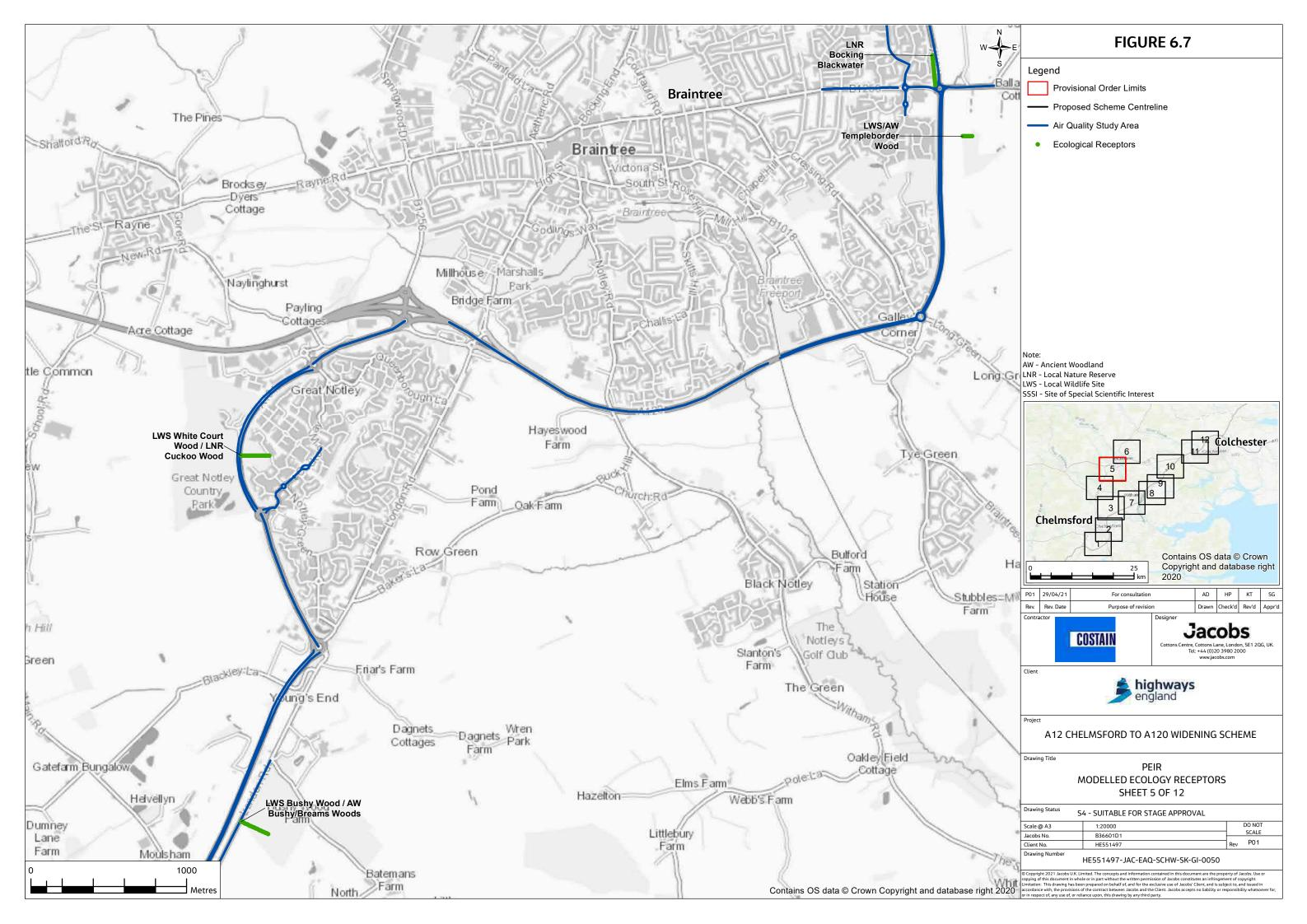


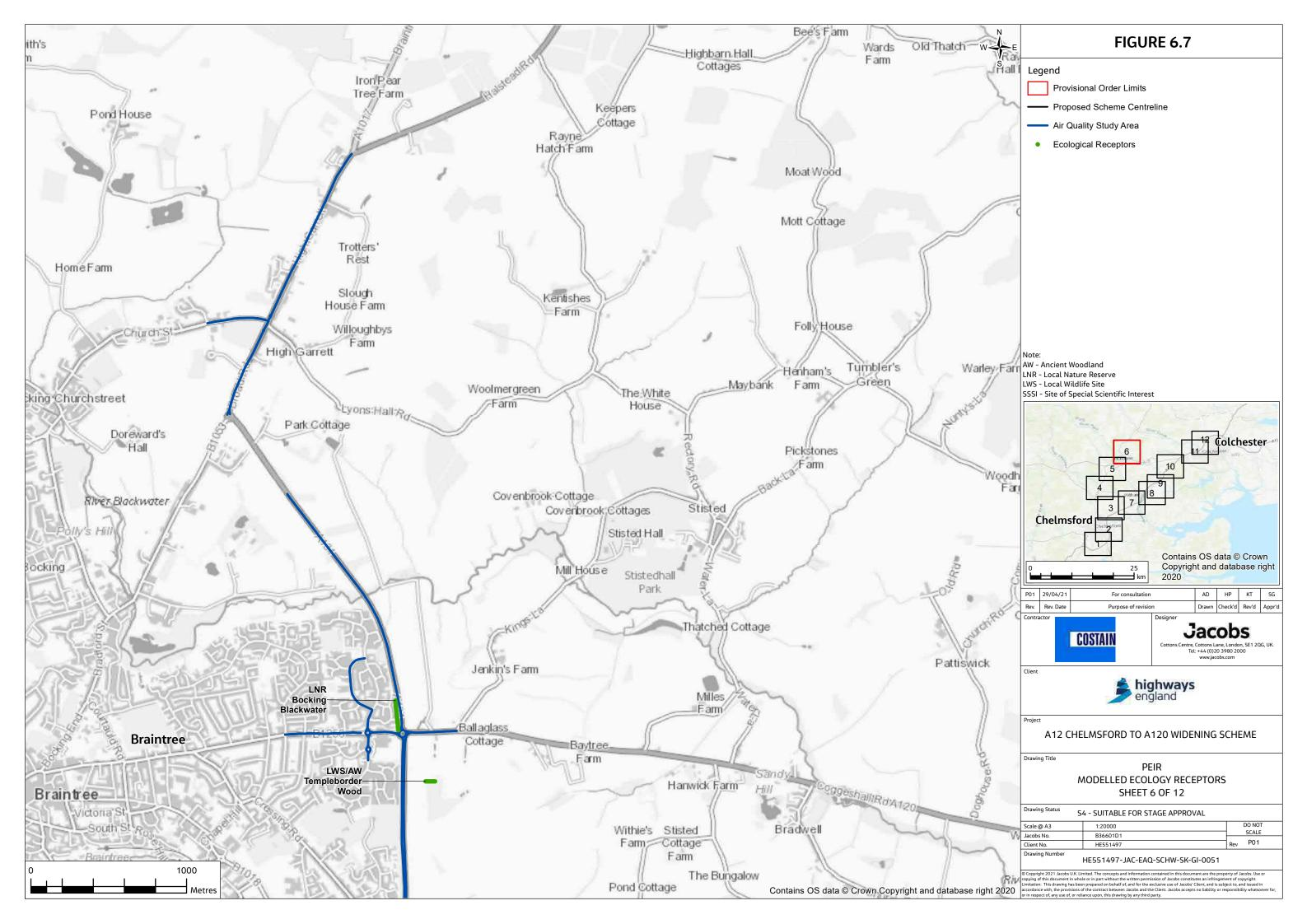


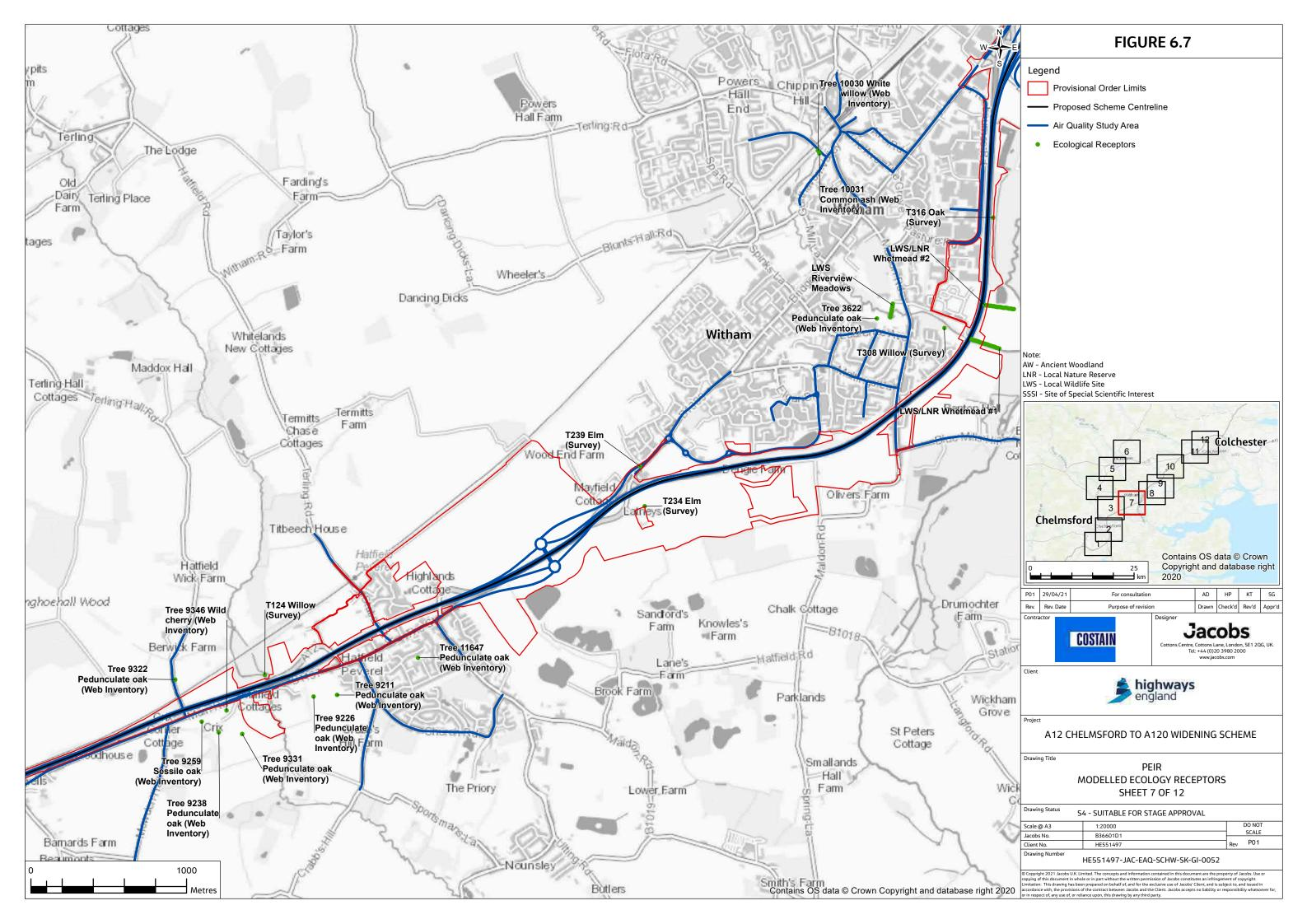


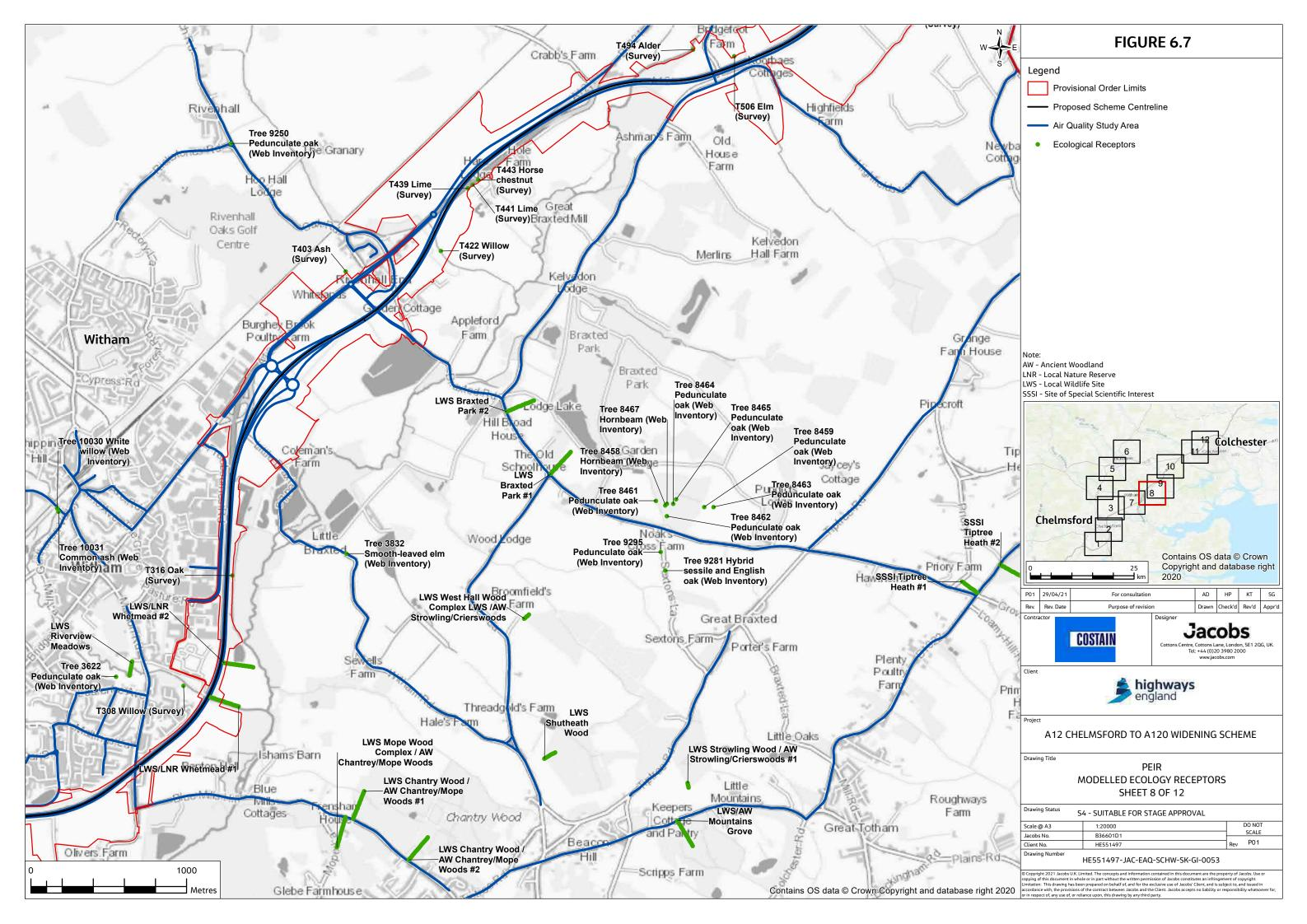


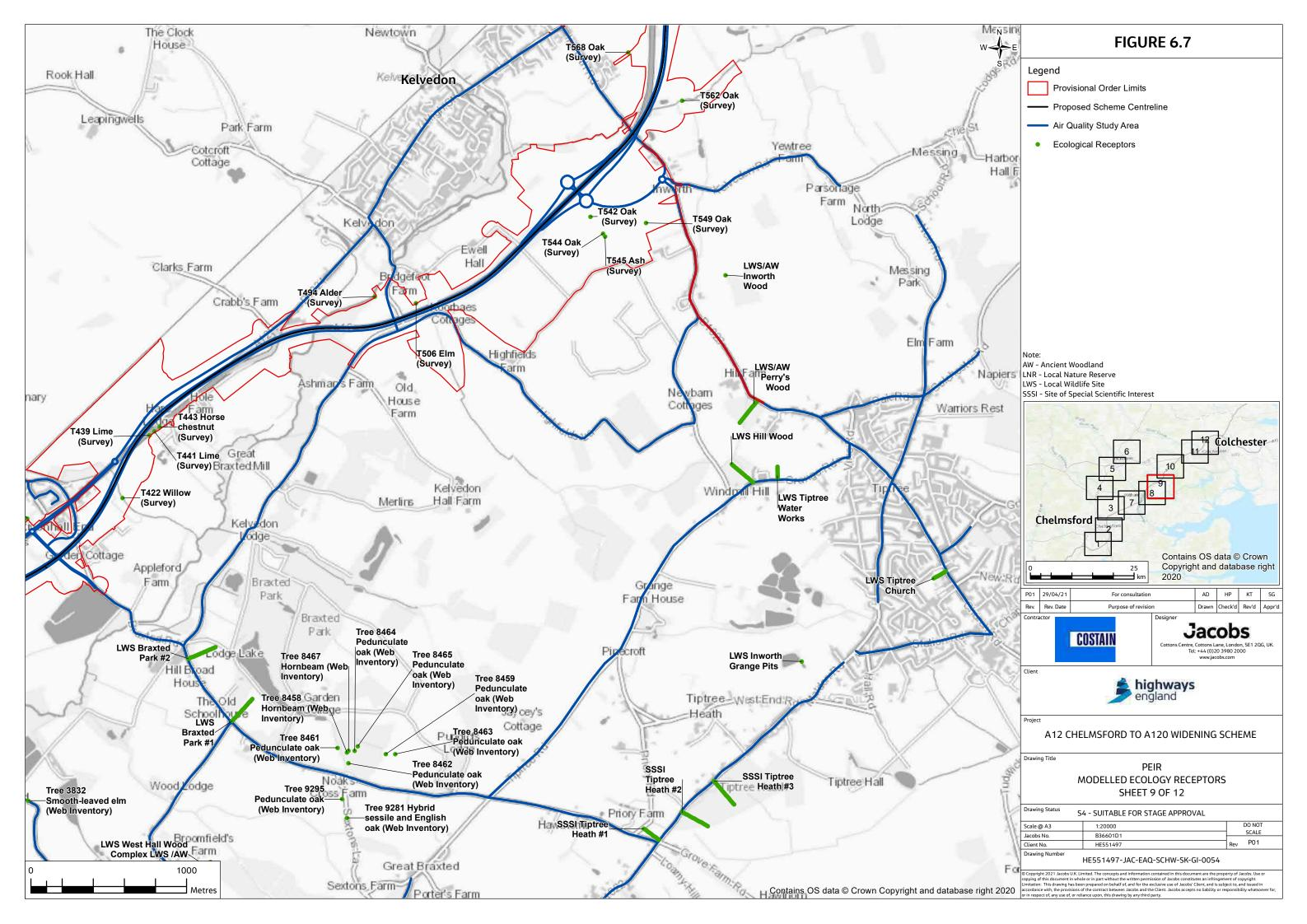


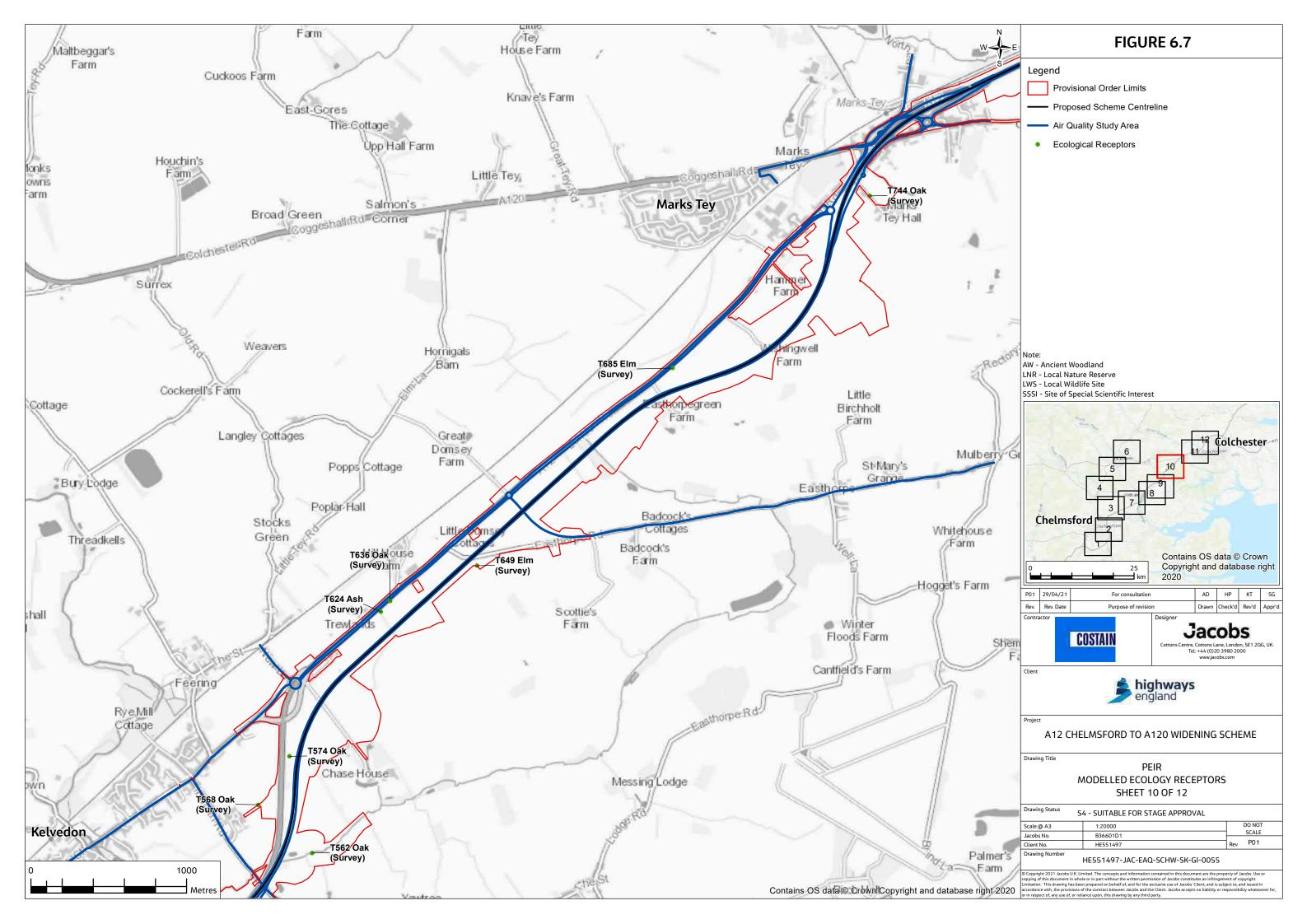


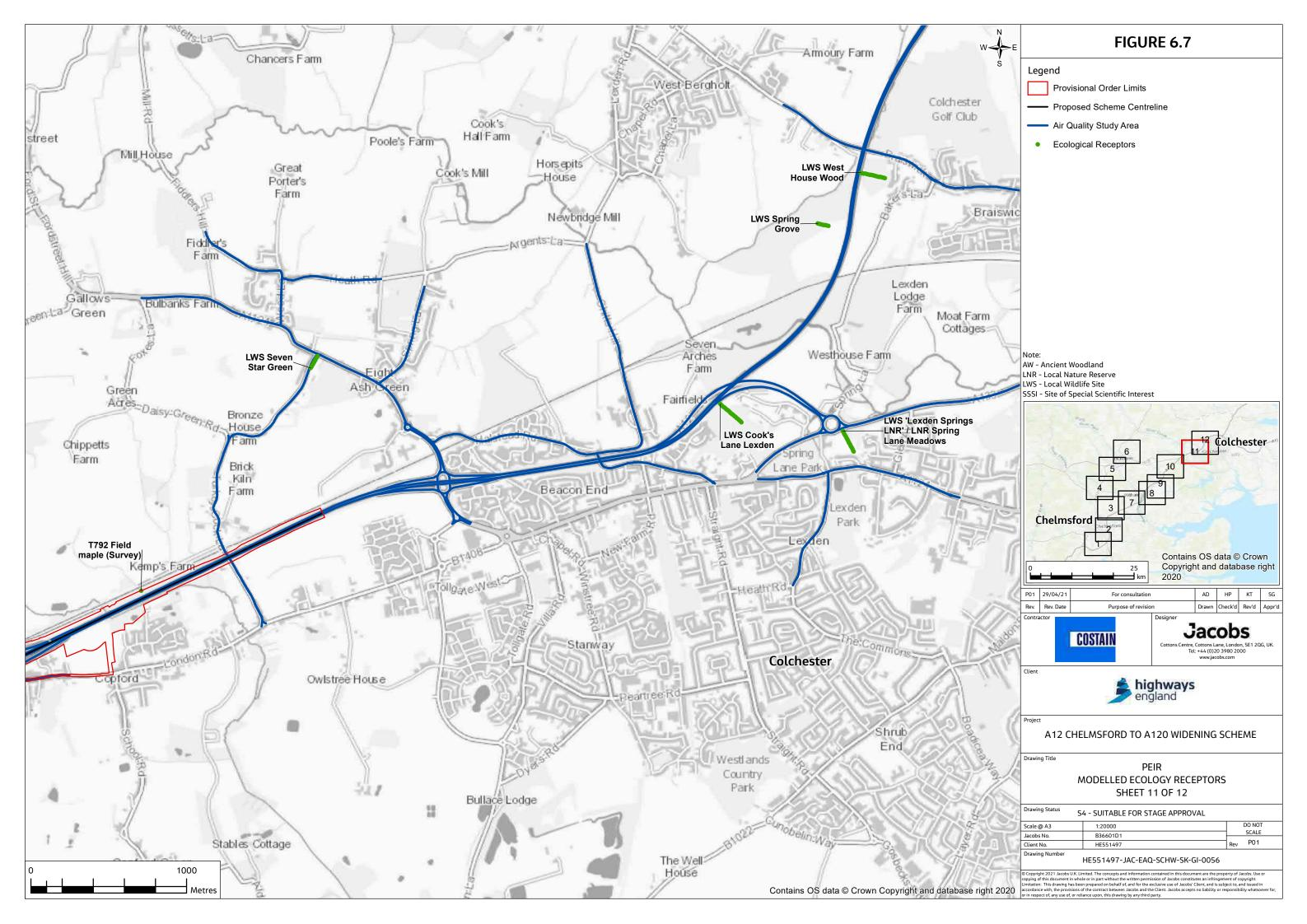


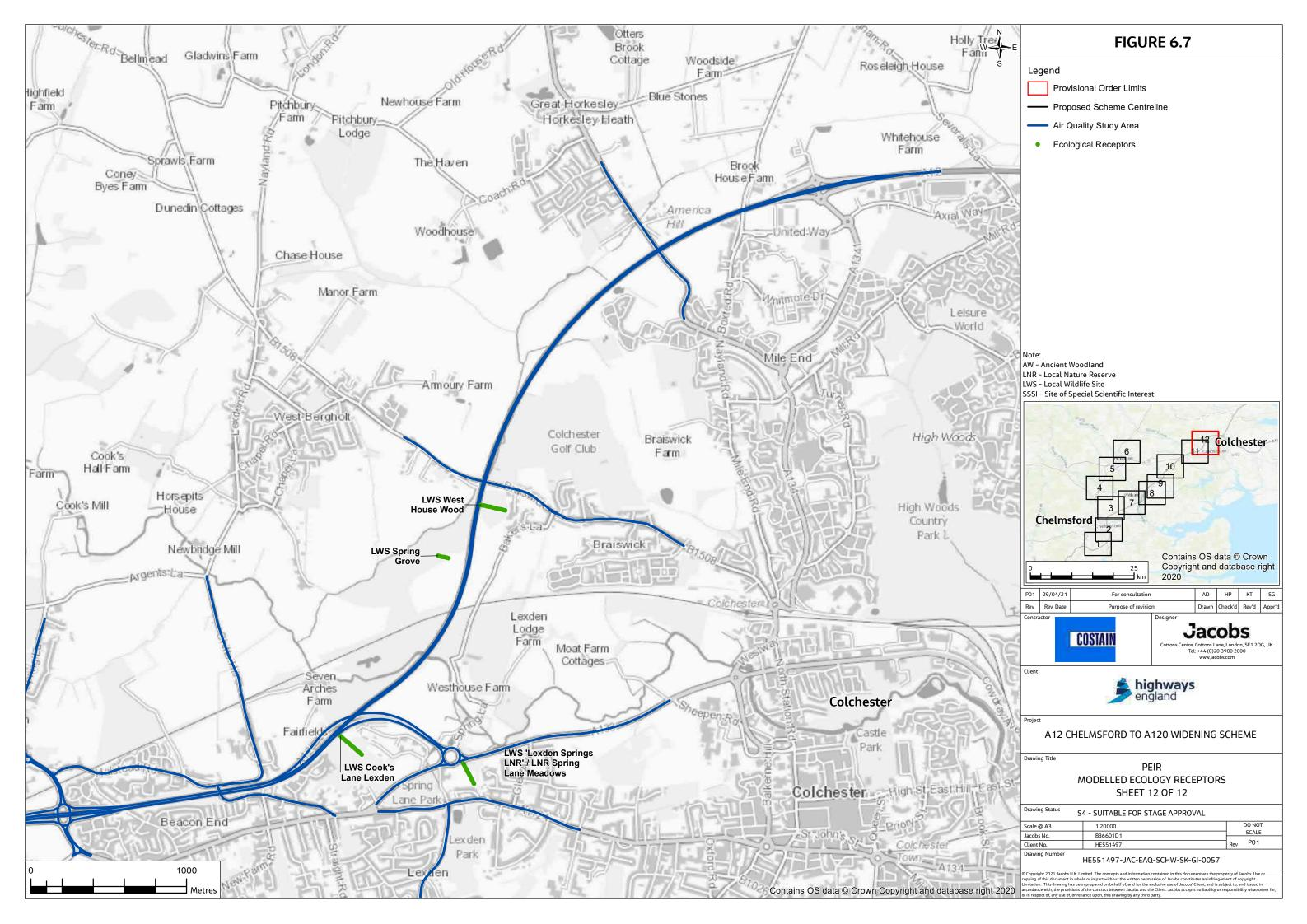


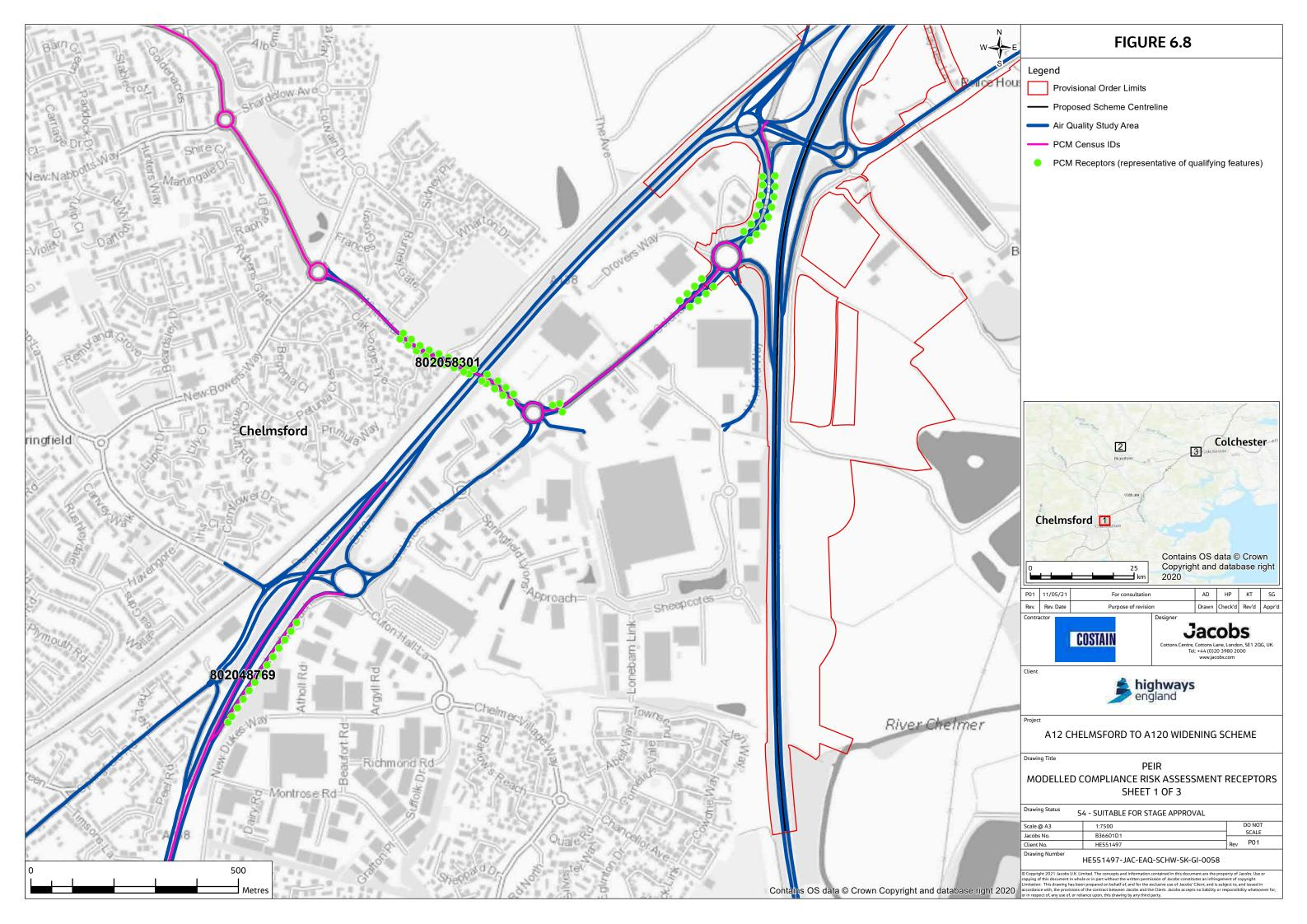


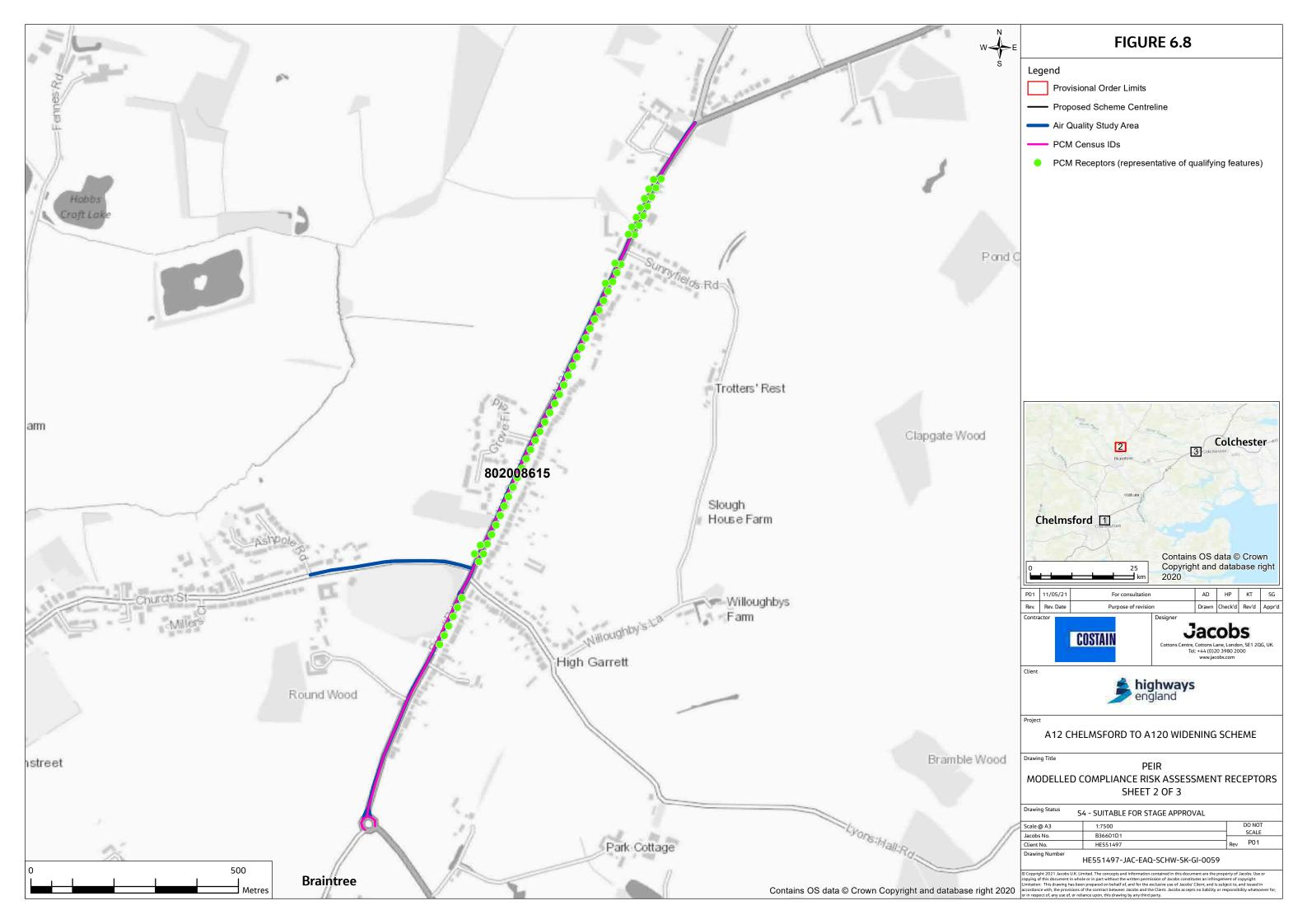


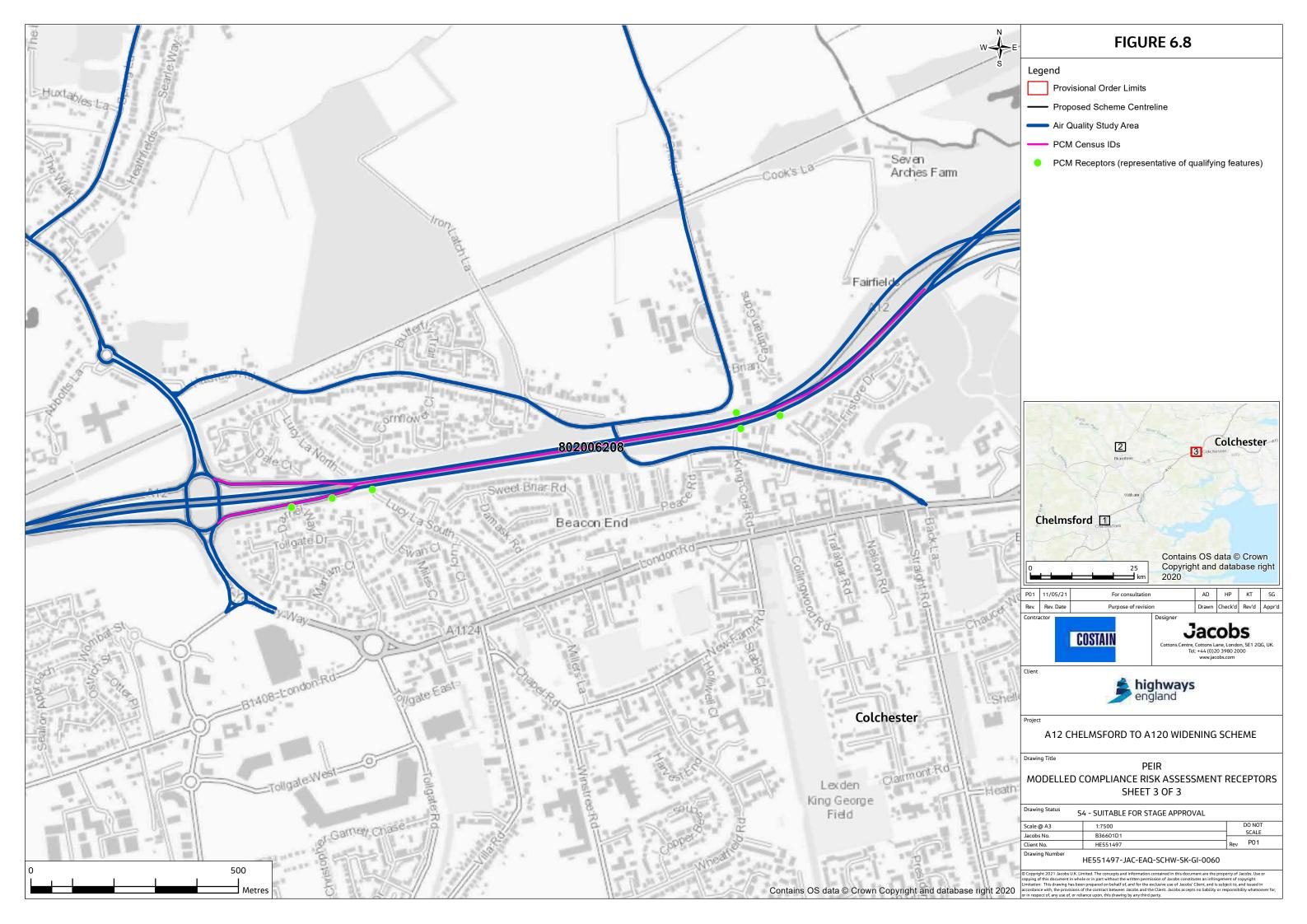


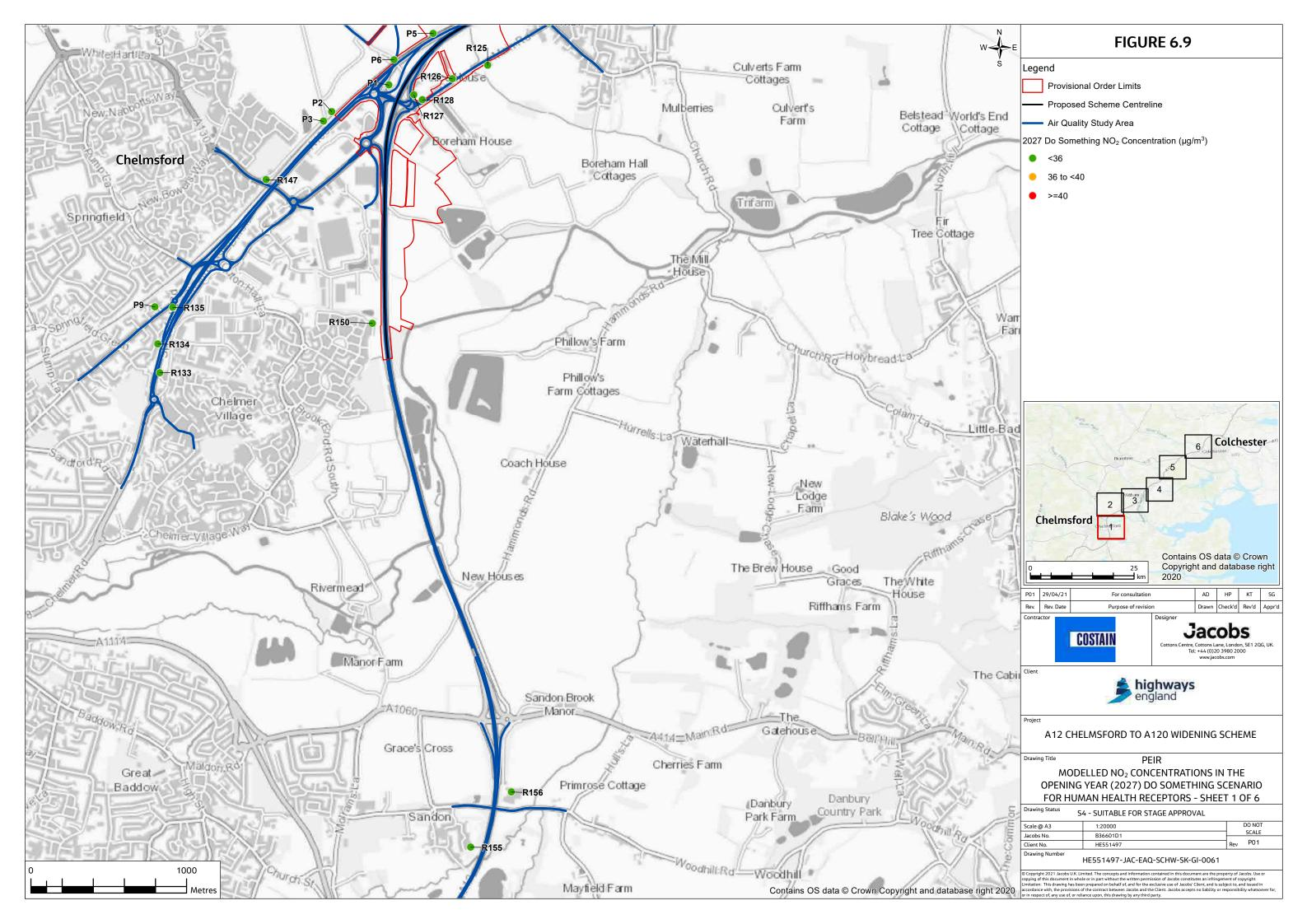


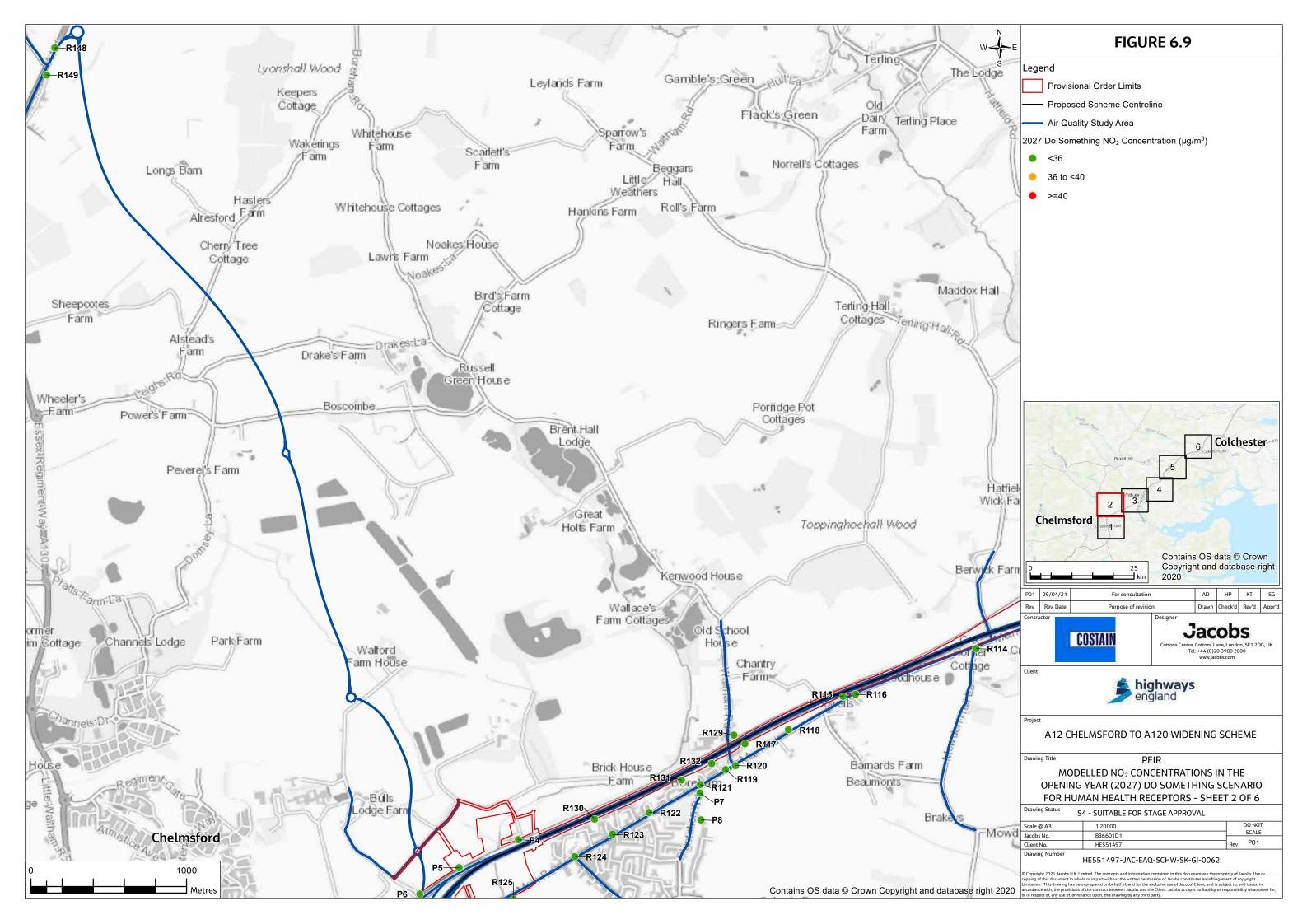


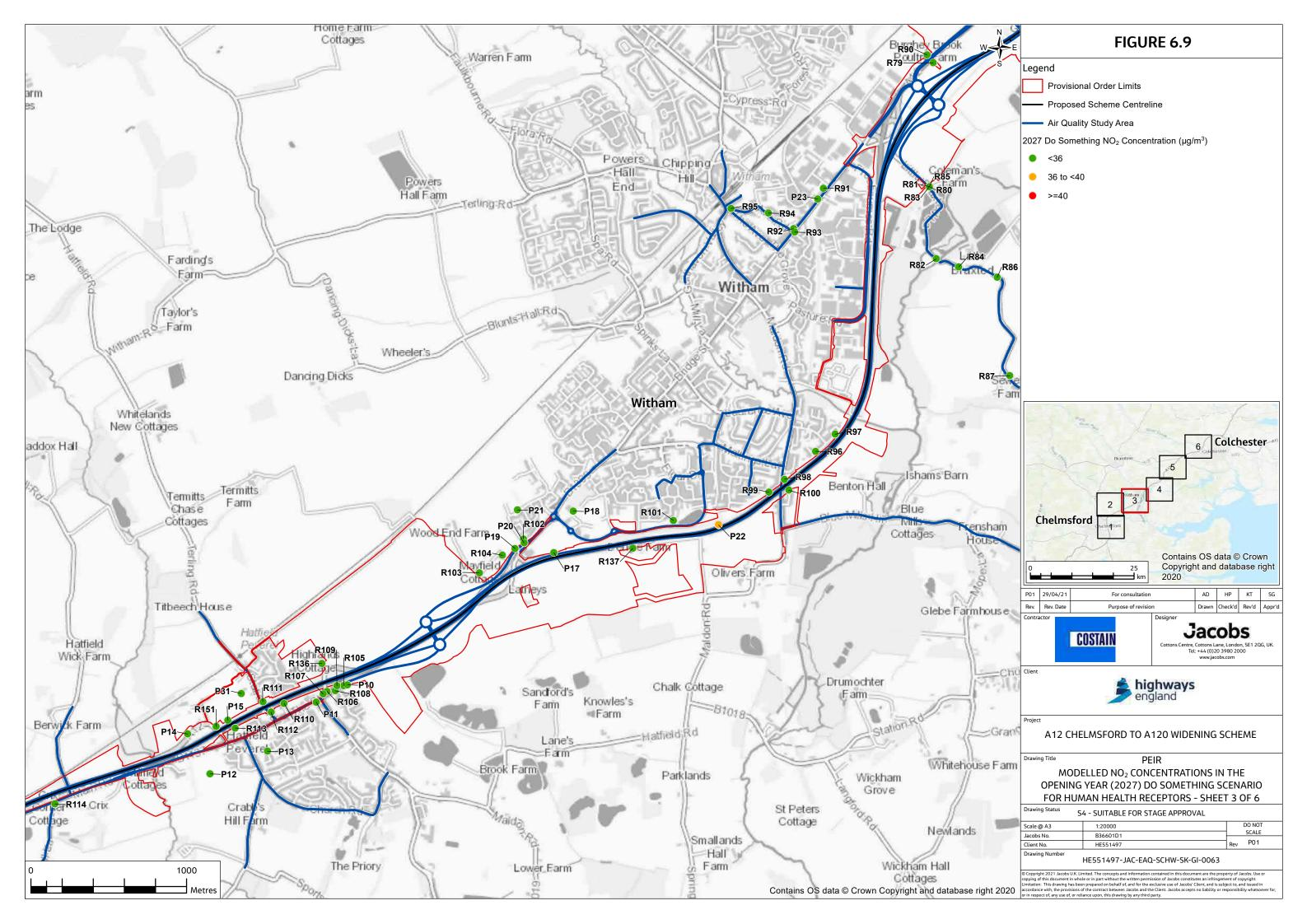


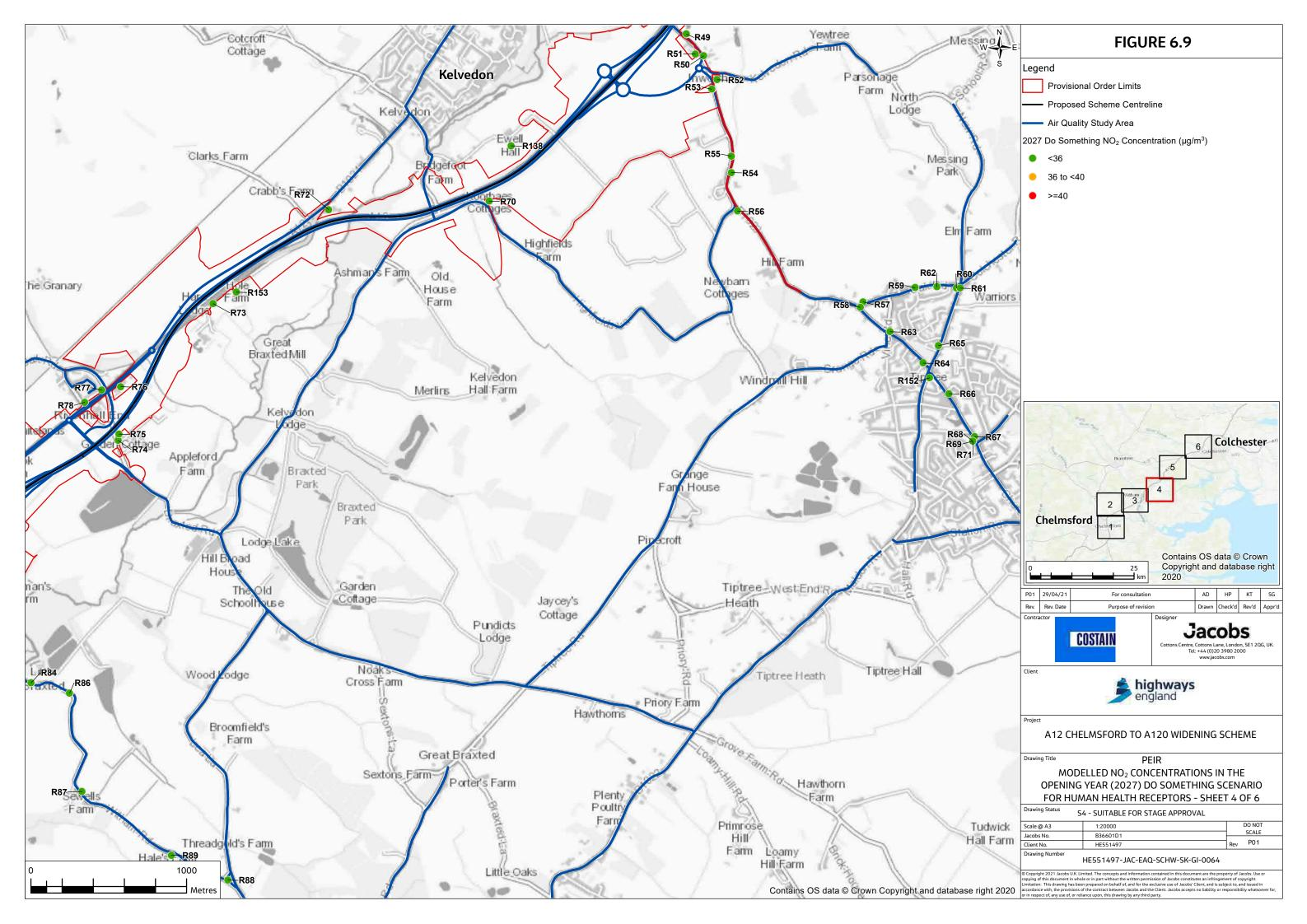


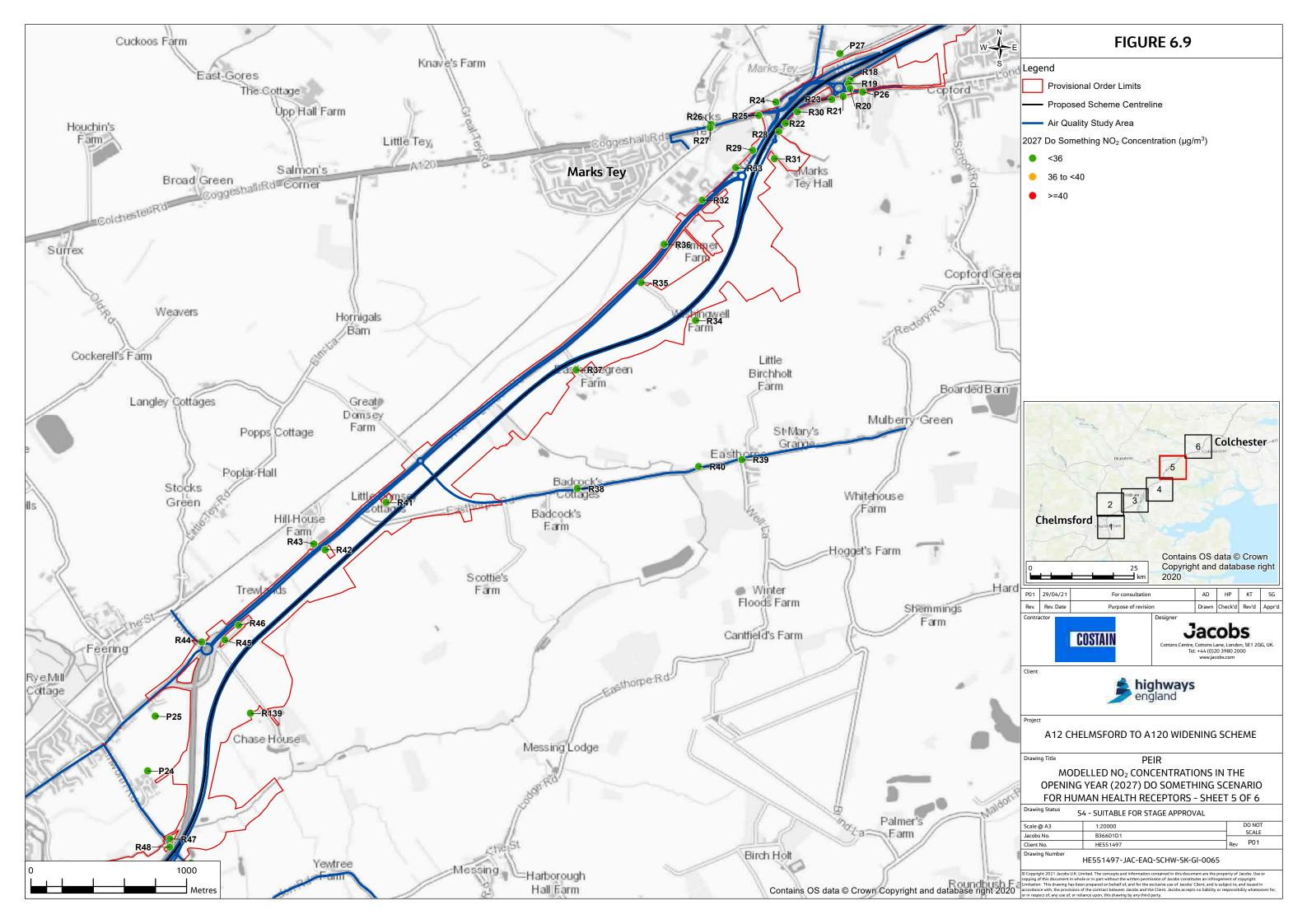


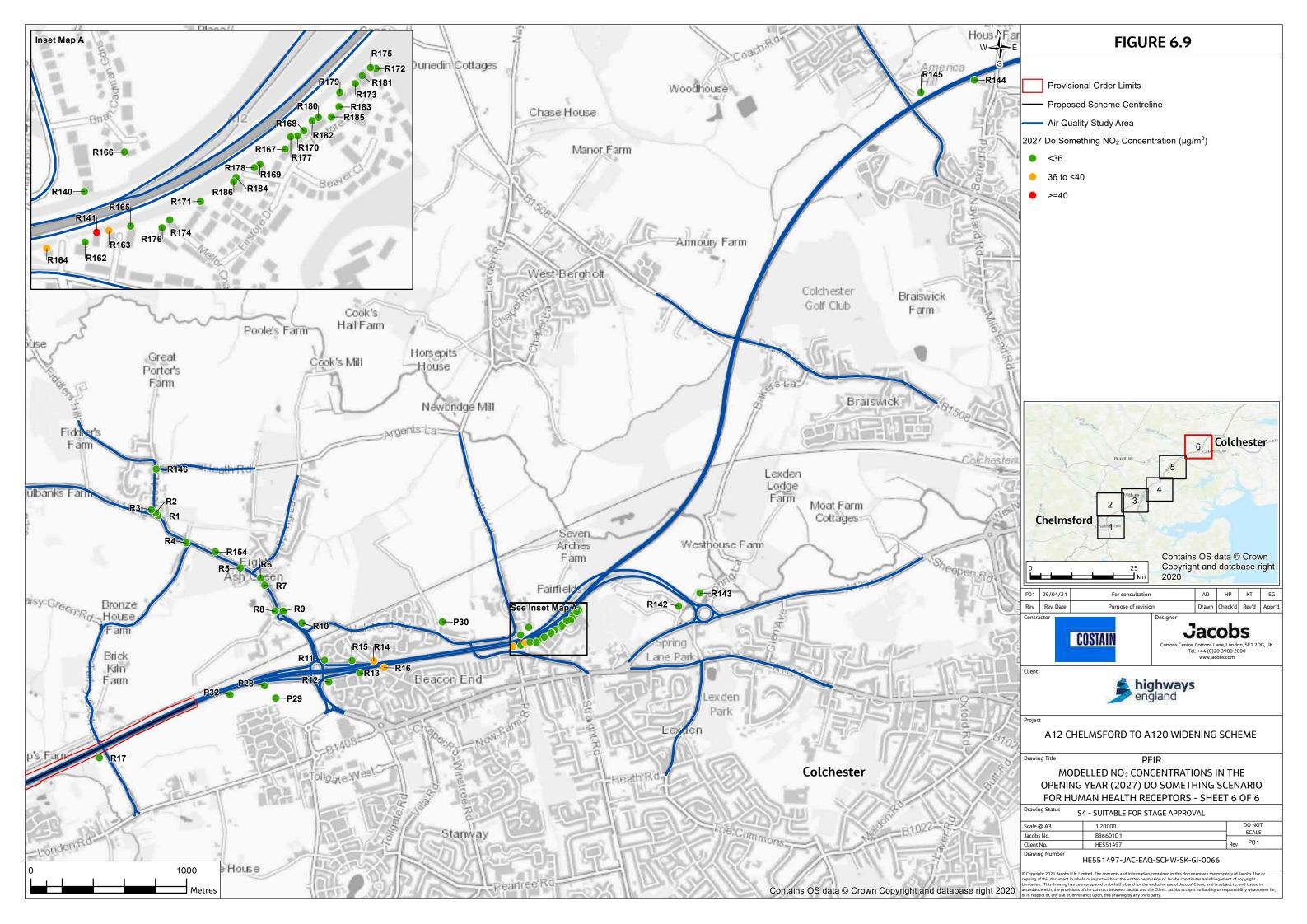


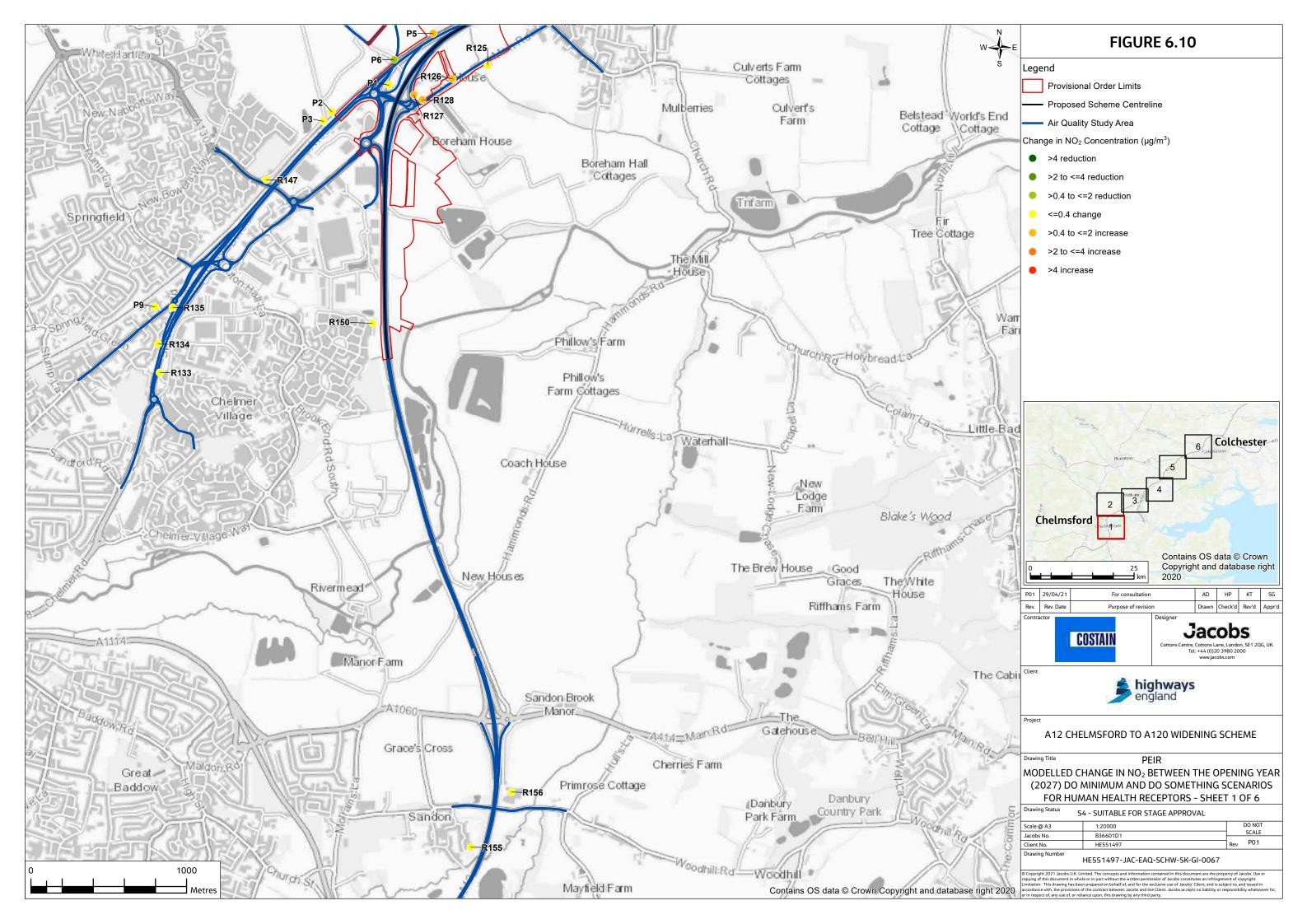


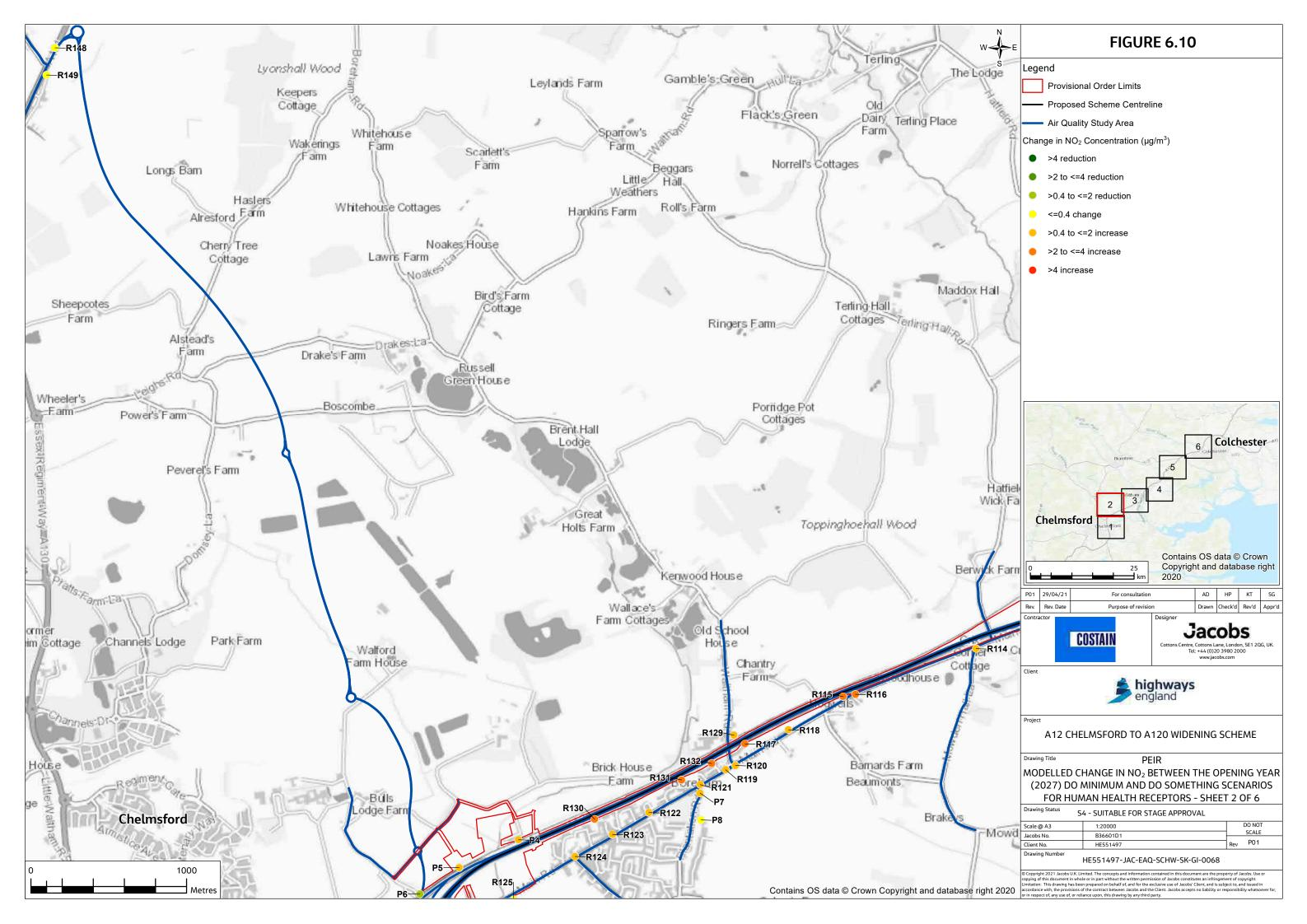


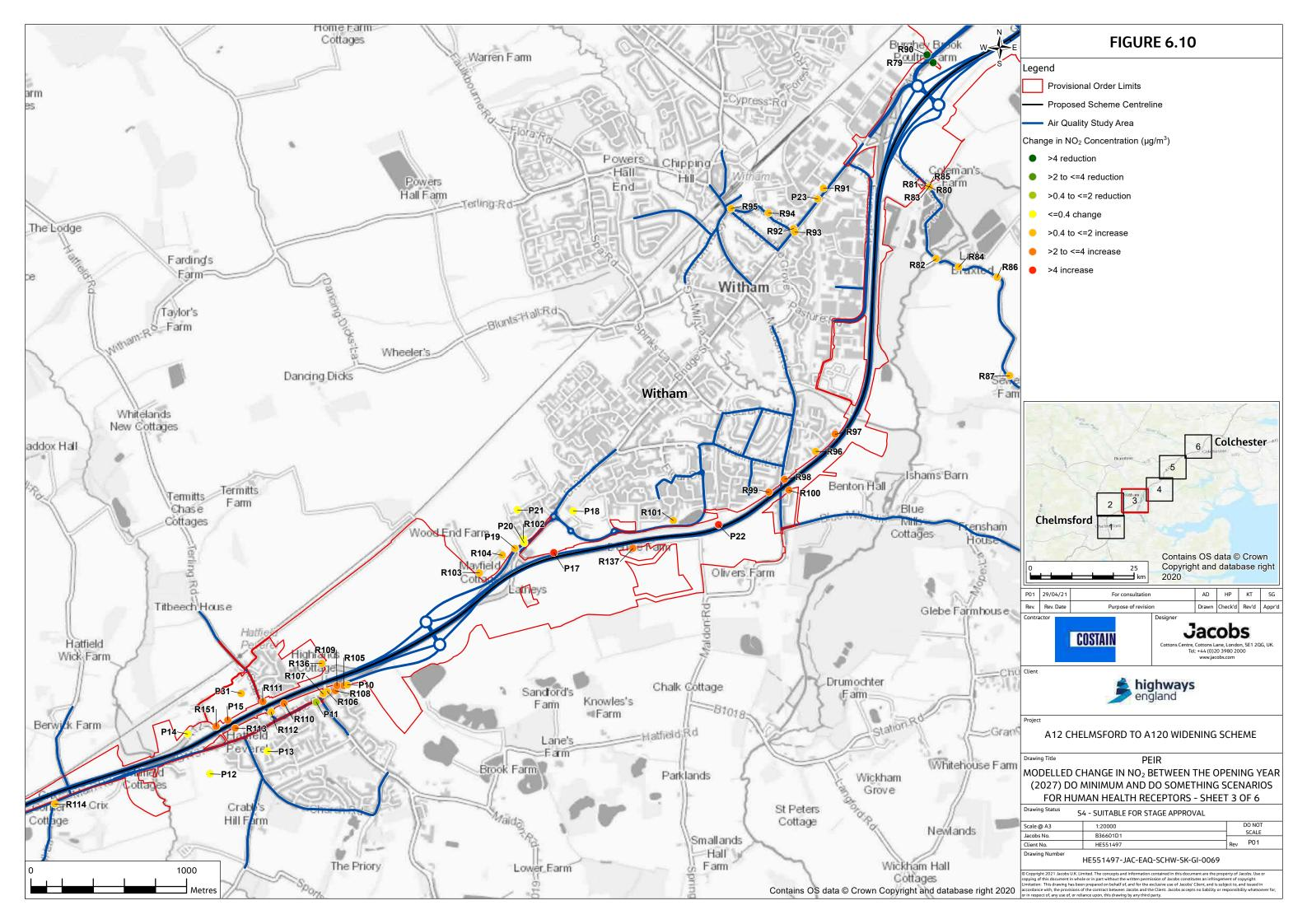


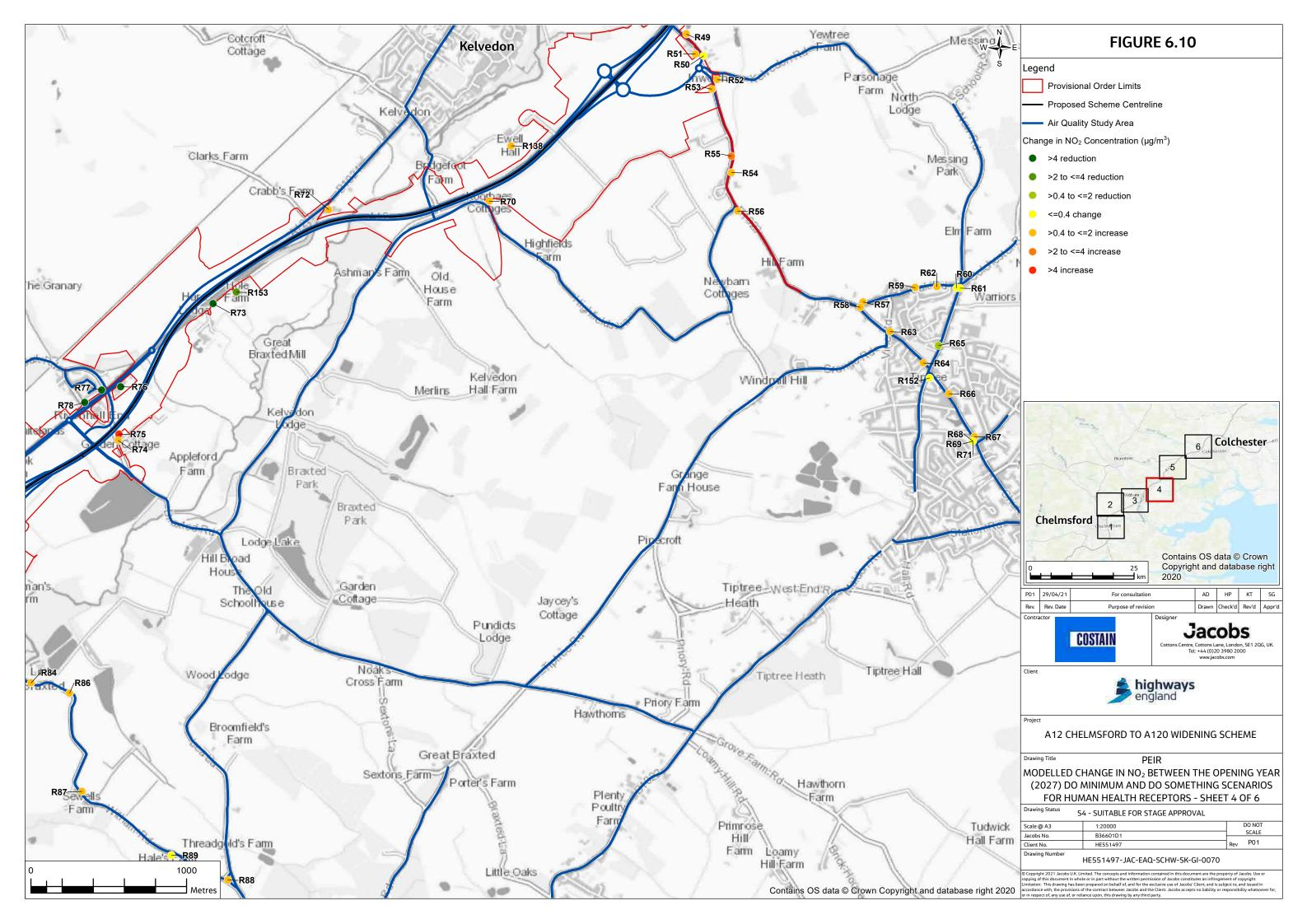


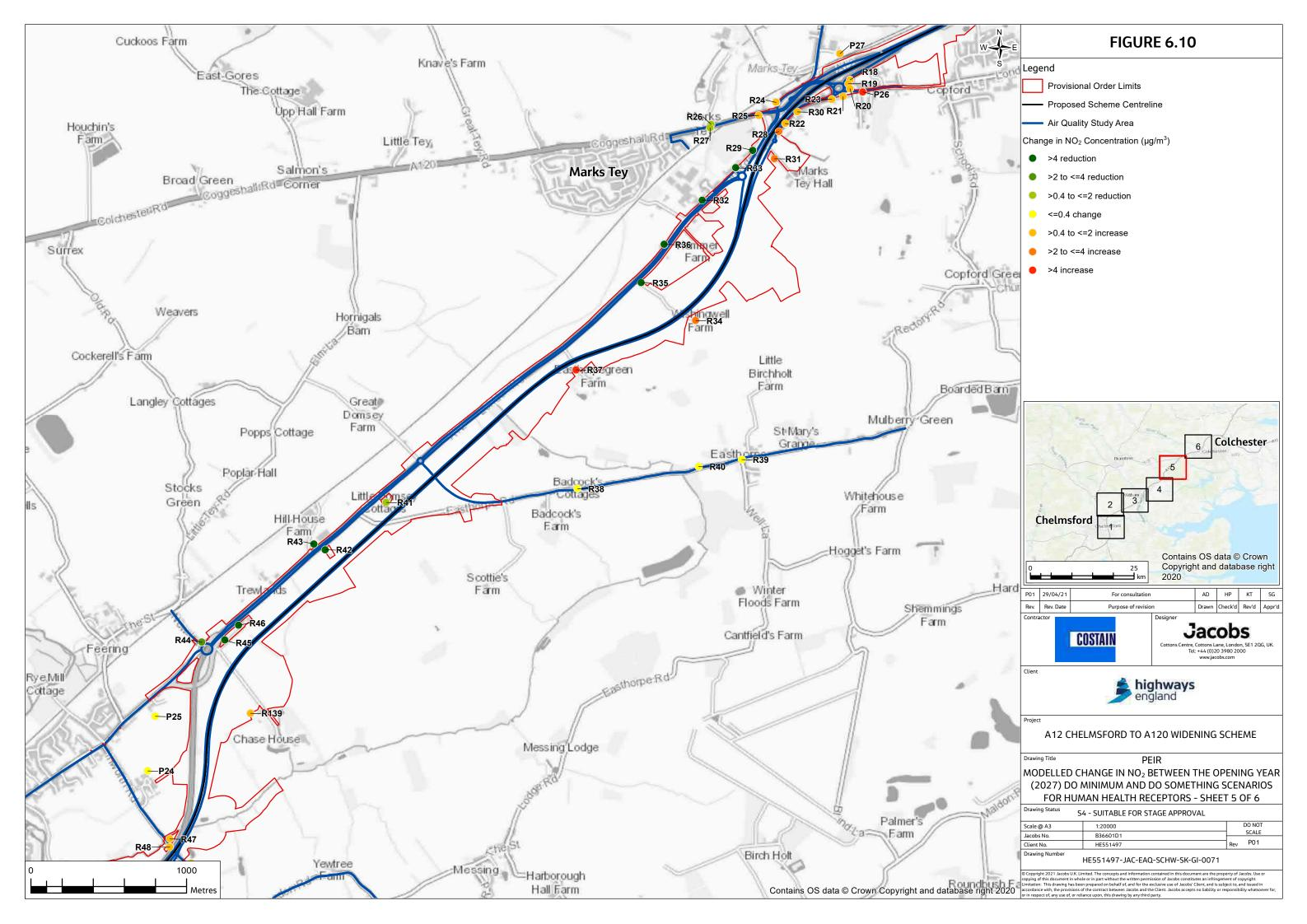












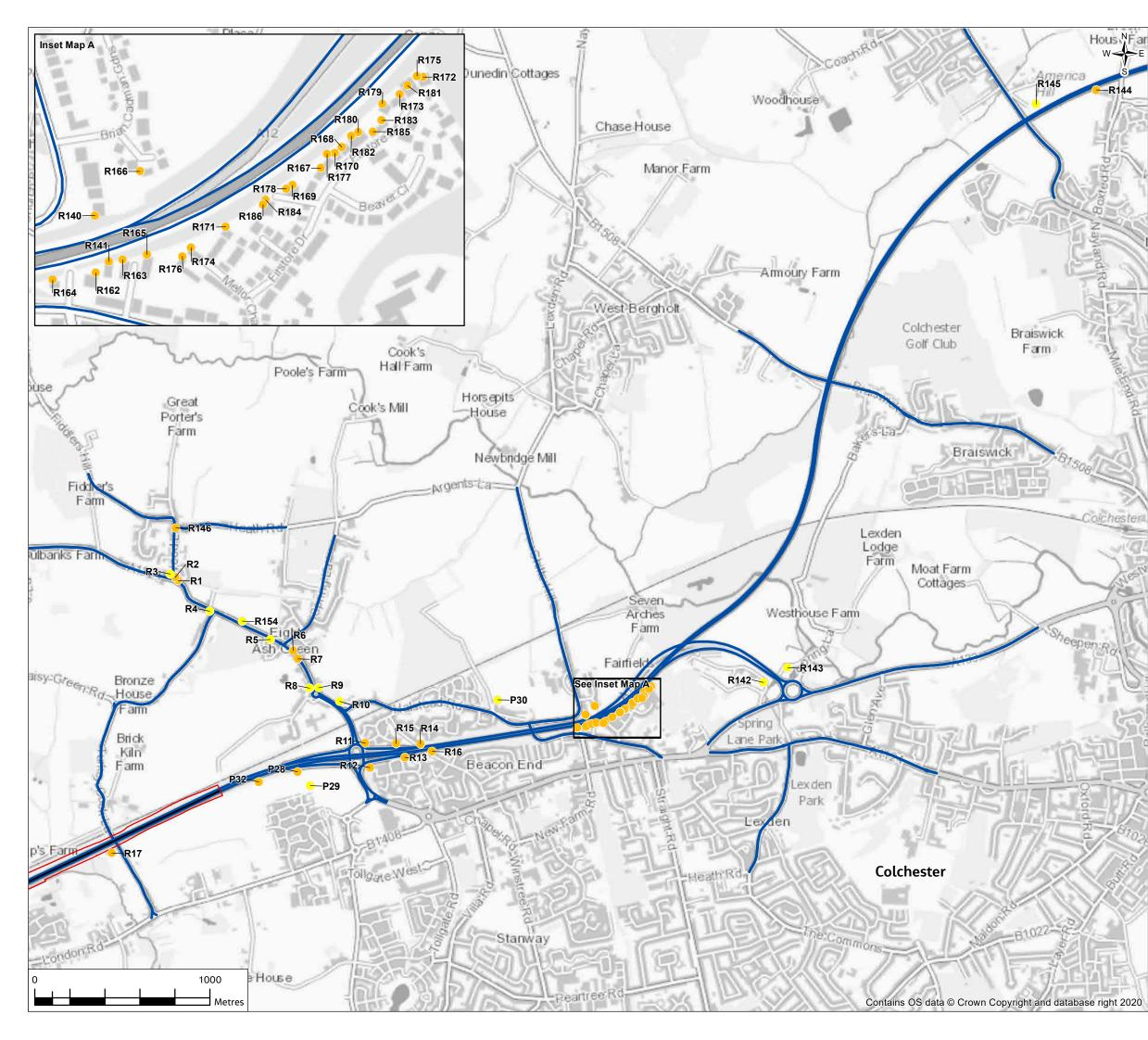


FIGURE 6.10

Legend

Provisional Order Limits

Proposed Scheme Centreline

Air Quality Study Area

Change in NO₂ Concentration (µg/m³)

- >4 reduction
- >2 to <=4 reduction</p>
- >0.4 to <=2 reduction</p>
 - <=0.4 change
- >0.4 to <=2 increase</p>
- >2 to <=4 increase
- >4 increase

